
The Road Ahead Investing in Infrastructure Renewal

DEPARTMENT OF TRANSPORTATION AND INFRASTRUCTURE 3 -YEAR CAPITAL INVESTMENT PLAN 2023 EDITION









THE ROAD AHEAD

INVESTING IN INFRASTRUCTURE RENEWAL

3-Year Capital Asset Management Plan for Transportation

Department of Transportation and Infrastructure Province of New Brunswick

P.O. Box 6000, Fredericton, NB, E3B 5H1, Canada gnb.ca

PDF English Version: 978-1-4605-3089-4 PDF French Version: 978-1-4605-3090-0

22-00192 | 2023.01




Table of Contents

Message from the Minister	4
Executive Summary	5
Introduction	6
DTI's Transportation 3-Year Capital Budget	7
Status of 2022 - 2023 planned projects	8
Notable Programs	27
Planned Capital Projects 2023 – 2024	29
Planned Capital Projects 2024 – 2025	47
Planned Capital Projects 2025 – 2026	65

Message from the Minister

I am pleased to share the 2023 edition of the Department of Transportation and Infrastructure's (DTI) 3-Year Capital Investment Plan for New Brunswick.

The updated version of the "The Road Ahead" maintains DTI's goal to provide the best service possible while maintaining fiscal responsibility for our projects.

We have made significant progress on many new and ongoing Capital infrastructure projects since the release of our initial 3-Year Capital Investment Plan in 2022.

In St. Martins, the new Vaughan Creek Covered Bridge was completed in September, becoming the only two lane covered bridge in New Brunswick.

In October, Fredericton's new Brookside Roundabout opened to traffic, a project made possible with the help of funding under our capital highway program.

While many communities celebrated the success of recently completed projects, "The Road Ahead - 2023" also details next steps for the renewal and replacement of many key assets, including some that are underway as part of multi-year construction plans.

This plan not only demonstrates how we manage our current transportation infrastructure, interact with communities, and collaborate with industry partners – it also shows how we will operate into the future with an active plan centered around DTI's existing asset management principles.



We believe this rolling three-year plan will continue to demonstrate our commitment to transparency and accountability in communicating directly with New Brunswickers.

As the Minister responsible for DTI, this second edition of "The Road Ahead" provides the next step in our ongoing progress toward ensuring the travelling public has safe, reliable, and resilient infrastructure for years to come.

Honourable Jeff Carr

Minister of Transportation and Infrastructure



Executive Summary

In spring 2022, the Department of Transportation and Infrastructure (DTI) released its first 3-Year Capital Investment Plan, called The Road Ahead. This plan outlined how DTI would build, repair and maintain the province's transportation network. The 3-Year Capital Investment Plan details expected investments in our transportation assets, including highways, bridges, large culverts and ferries. The 2023 edition of The Road Ahead is the second release of a rolling 3-Year plan and identifies planned capital investments for the fiscal years 2023-2025. This edition of The Road Ahead includes an update on completed, new and ongoing projects and programs, including the status of the projects from 2022.

Developing and publishing a rolling 3-Year Capital Investment Plan demonstrates transparency and accountability regarding future projects and has several main benefits, including the following:

- DTI has a defined plan for project implementation over the next three years.
- The public is informed of when and where work is planned.
- Industry has the opportunity to plan for upcoming work. Early identification of projects is a large step in efficiently delivering capital programs.
- The public is informed on the status of ongoing projects and any changes to projects and/or programs.
- Over the next three years, \$ 1.3 Billion is planned to be invested. The plan forms the basis for the multi-year budget submission and provides a level of detail that helps government understand the financial resources required to finance the identified projects and programs.

Introduction

DTI uses a process that relies on asset management principles to plan and prioritize projects for the province's transportation network. Doing the right repair, at the right time, at the right location for the life cycle of the assets is the key to extending their useful life, while minimizing capital investments in the long term. DTI's main focus continues to be preserving existing assets.

On an ongoing basis, the department pursues strategic partnership opportunities, including federal cost-shared funding for capital infrastructure projects. This allows us to leverage our provincial capital budget and enables the department to maximize value for money when addressing infrastructure challenges.

The 2023 edition of the 3-Year Capital Investment Plan is the annual update of the **original release** in spring of 2022. This update includes a new list of projects for 2025-2026 and a status report on the 2022-2023 projects that were published in the previous release.

While all of the projects in this document are planned to be completed, projects may change based on logistics, budgetary matters, and other factors. Any variations to the plan will be described in the following year's status report.



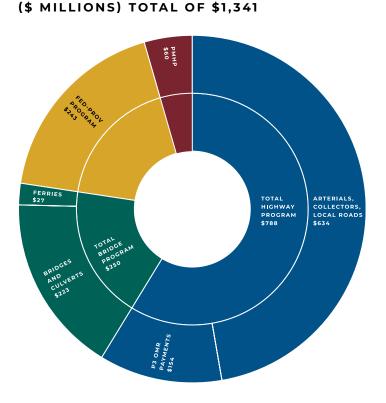


DTI's Transportation 3-Year Capital Budget

2023-2025

As shown in Figure 1, approximately \$1.3 Billion is planned to be invested over the next three years in transportation projects. This budget breakdown is subject to change annually, depending on yearly budget approvals.

FIGURE 1:
3-YEAR CAPITAL INVESTMENT PLAN



Total Federal/Provinical

Program \$243

Total Highways Program \$788 Total Bridge Progam \$250 In Figure 1, the Bridge Program provides funding for the construction of Bridges, Ferries and Ferry Landings. The Highway Program provides funding for the construction and upgrading of Provincial Highways. The Federal-Provincial Program provides funding for cost-sharing agreements between New Brunswick and the Federal Government for the construction and upgrading of Highways and Bridges. The Provincial-Municipal Highway Partnership (PMHP) is a program between DTI and municipalities, which was formally known as Municipal Designated Highway Program (MDH). The PMHP provides funding to support rehabilitation and repairs to Provincially Designated Highways within municipalities.

To find out about projects in your area and to access the online public viewer, visit gnb.ca/TheRoadAhead

Status of 2022 - 2023 planned projects

There were many challenges to overcome in 2022. Rising inflation, supply chain delays and a more than 60 per cent fuel price increase meant that adjustments to original project estimates were required. DTI met these challenges by implementing measures that enabled projects to move forward while supporting contractors and industry associations. Below is a status update on the projects planned for 2022-2023.

PAVING ARTERIALS

ROUTE 1 — ROUTE 99

ROAD NAME	DESCRIPTION	STATUS	COMMENT
Route 2	Meadow Brook (M298) Area toward Renaissance Street — Asphalt - Minor Rehab	Complete	
Route 3	Murray Road Area to Costello Road Area — Asphalt - Reconstruction	Complete	
Route 7	End of Four Lane toward Milligan Creek (M452) — Asphalt - Minor Rehab	Complete	
Route 8	Oldfield Road to Bartibog River Bridge (B144) — Asphalt - Minor Rehab	Complete	
Route 8	Russellville Road to Big Eskedelloc River (B438) Area — Asphalt - Minor Rehab	Complete	
Route 10	Grub Road Area to Research Section Area — Asphalt - Minor Rehab	Complete	
Route 10	Railroad Crossing Area to Immigrant Road Area — Asphalt - Reconstruction	Complete	
Route 11	Dalhousie Junction Railroad Overpass (D050) to Robinson Lake Road — Asphalt - Major Rehab	Complete	
Route 11	Beresford Town Limit to Acadie Street Underpass (B390) Area — Asphalt - Major Rehab	Complete	
Route 11	Herberts Road Area to Des Bouleaux Street — Asphalt - Major Rehab	Complete	
Route 11	Edward Drive toward Grand Dune Shore Road — Asphalt - Major Rehab	Complete	
Route 11	Little Buctouche River Bridge (L350) to Buctouche River Bridge (B771) — Asphalt - Major Rehab	Complete	
Route 15	Power Line Area to Route 132 (Westbound) — Asphalt - Major Rehab	Complete	
Route 16	Cherry Burton Road Area to Gaspereau River No. 2 (G150) — Asphalt - Reconstruction	Complete	
Route 17	Upsalquitch River Road toward Glenwood — Asphalt - Major Rehab	Complete	
Route 17	Robinson Brook (R465) Area toward Whites Brook Area — Asphalt - Major Rehab	Complete	

PAVING COLLECTORS

ROUTE 100 — ROUTE 199

ROAD NAME	DESCRIPTION	STATUS	COMMENT
Route 101	Gillett Road Area to Boyne Road — Asphalt - Reconstruction	Complete	
Route 104	Route 610 Area to Central Hainesville Road — Asphalt - Major Rehab	Complete	
Route 105	Maple Street Area to End of Four Lane -Asphalt (Excluding Brookside Drive Intersection and Roundabout) — Minor Rehab	Complete	
Route 108	Drummond Village Limit toward Davis Mill Road — Asphalt - Major Rehab	Complete	
Route 114	Stoney Creek Road to Duffy Road Area — Asphalt - Major Rehab	Complete	
Route 117	P. Mazerolle Road Area to Daigle Road Area — Asphalt - Major Rehab	Complete	
Route 119	Route 1 to Ferry Landing (Roundabout Not Included) — Asphalt - Major Rehab	Complete	
Route 134	Blair Malcolm Road to Route 280 — Asphalt - Minor Rehab	Complete	
Route 134	Des Boudreau Road to des Allain Road — Asphalt - Major Rehab	Complete	
Route 144	Doucet Road toward Lavoie Road — Asphalt - Minor Rehab	Complete	
Route 180	Bernard Road to Ottawa Road Area — Asphalt - Major Rehab	Complete	

PAVING LOCALS

ROUTE 200 - ROUTE 999 AND NAMED ROADS

ROAD NAME	DESCRIPTION	STATUS	COMMENT
Route 313	Portage Road Area to St-Pierre Street — Asphalt - Minor Rehab	Complete	
Route 350	R Breeze Road Area to Sév¬ére Road — Asphalt – Reconstruction	Complete	
Route 420	Route 415 to Hilltop Road Area — Asphalt - Minor Rehab	Complete	Work completed with revised scope
Route 490	Ammon Road to Shediac River #7 — Asphalt – Major Rehab	Complete	
Route 530	Downing Street to Goguen Court — Asphalt – Reconstruction	Complete	
Route 620	South Tay River No.1 Area (S644) to Orchard Lane Area — Asphalt - Reconstruction	Complete	
Route 885	North River Bridge No. 2 (N510) Area to Route 2 Ramps (Second Seal) — Asphalt – Conversion **	Complete	
Route 905	Sanitorium Road toward Westmorland/Albert County Line — Asphalt – Reconstruction *	Complete	
Route 950	Pit Road Area to Cap Pelé Village Limit — Asphalt - Minor Rehab	Complete	Work completed with revised scope
Blair Malcolm Road	Route 134 to Railroad Crossing — Asphalt – Major Rehab	Complete	
Canada Street	Fredericton City Limit to Route 148 Intersection — Asphalt – Conversion **	Complete	
Clements Brook Road	Riverview East Drive to Route 1 On Ramp — Asphalt - Reconstruction	Complete	
Pallot Road	C528 to Peat Moss Plant — Asphalt - Minor Rehab	Complete	
Riverview East Drive	Anderson Road Area to Clements Brook Road — Asphalt - Reconstruction	Complete	
Rivière- Madawaska Road	Edmundston City Limits to Saint-Joseph Road — Asphalt - Reconstruction	Complete	
Rivière- Quisibis Road	2020 Contract to Therrien Road Area — Asphalt - Minor Rehab	Complete	
**Converting As	**Converting Asphalt to Chipseal		

CHIPSEAL

ROAD NAME	DESCRIPTION	STATUS	COMMENT
Acton Road	Maplehurst Road to End of Chipseal — Pulv/Double Seal	Complete	
Acton Road	Beginning of Designation to Route 105 — Pulv/Double Seal	Complete	
Agnew Lane	Highfield Road to Island View Drive — Levelling	Complete	
Aspen Street	Highfield Road to Island View Drive — Levelling	Complete	
Baisley Road	Saint-Joseph Road to Quebec-New Brunswick Border — Reseal	Complete	
Beaverdam Court	Route 101 to End of Designation — Reseal	Complete	
Belle Drive	Highfield Road to End of Designation — Levelling	Complete	
Benton Road	4.5km from Route 165 to 1km past Carleton-York County Line — Second Seal	Complete	
Billings Street	Sherrdon Crescent to End of Designation — Reseal	Complete	
Birch Hill Crescent	Route 490 to Route 490 (In Loop) — Reseal	Complete	
Birdton Road	Route 617 to Crow Hill Road — Second Seal	Complete	
Bloomfield Ridge South Road	Centennial Road to End of Chipseal — Pulv/Double Seal	Complete	Work completed with revised scope
Boyne Road	Junction of McPherson Beach Road and Little Lepreau Road to End of Designation — Reseal	Complete	
Buckley Settlement	Westmorland/Kings County Line to Anagance Ridge Road — Pulv/Double Seal	Complete	
Burnside Road	Port Elgin Village Limit to End of Designation — Levelling	Complete	
Campbell Settlement Road	Nackawic Town Limit toward Stairs Hill Road — Pulv/Double Seal	Complete	
Canobie Road	End of Public Road to Route 340 — Pulv/Double Seal	Complete	
Central Hainesville Road	Route 104 to Flume Road — Reseal	Complete	
Coburg Cross Road	Route 16 to Coburg Road — Reseal	Complete	
Coburg Road	Route 16 to End of Designation — Reseal	Complete	

Cochrane Road	Route 880 to End of Designation — Reseal	Complete
Colonial Drive	Knightville Road to Dyer Lane — Reseal	Complete
Courtney Street	Highfield Road to Katie Avenue — Levelling	Complete
Crabbe Mountain Road	Central Hainesville Road to End of Designation — Pulv/Double Seal	Complete
Crow Hill Road	Route 617 to End of Chipseal — Second Seal	Complete
Daley Court	Sherrdon Crescent to End of Designation — Reseal	Complete
Davidson Road	Route 895 to Gravel — Second Seal	Complete
Dean Road	Route 105 to End of Designation — Reseal	Complete
de l'Avenir Street	Route 335 to End of Designation — Reseal	Complete
des Lavoie Road	Edmundston City Limit to Du Pouvoir Road — Levelling	Complete
du Moulin Road	Start of Chipseal to LeBlanc Road — Reseal	Complete
Dugan Road	Speerville Road to Debec Road — Reseal	Complete
Dugas Road	Route 11 to Grande-Anse Village Limit Sign — Second Seal	Complete
Dyer Lane	Knightville Road to Colonial Drive — Reseal	Complete
Elm Hill Road	Route 102 to Upper Hampstead Road — Reseal	Complete
E. Morais Road	Principal Road to End of Designation — Reseal	Complete
Enterprise Road	2021 Contract toward End of Designation — Pulv/Double Seal	Complete
Evans Road	Route 690 to Minto Village Limit — Reseal	Complete
Fennell Drive	Plumweseep Cross Road to Morgan Street — Reseal	Complete
First Lake Road	Junction of Brawley Road/Second Lake Road to End of Designation — Second Seal	Complete
Flume Drive	Central Hainesville Road to Central Hainesville Road — Reseal	Complete
Frigault Road	Route 134 to Kouchibouquac Park Boundary — Pulv/Double Seal	Complete

Route 127 to Route 127 (In Loop - South to North) — Reseal	Complete
Leblanc Road to End of Designation — Reseal	Complete
Roy Scenic Drive to Red Oak Drive — Reseal	Complete
Route 420 to 2006 Reseal — Levelling	Complete
Route 420 to 2006 Reseal — Pulv/Double Seal	Complete
Beckwith Road to Harvey Road — Reseal	Complete
End of Designation to Harvey Cross — Reseal	Complete
Porter Cove Road to End of Designation — Reseal	Complete
Carlisle Road to End of Designation — Levelling	Complete
Carlisle Road to Highfield Road — Levelling	Complete
Belle Drive to Carlisle Road — Levelling	Complete
Barnettville Road to Gravel — Levelling	Complete
Route 715 to Ferry Landing — Reseal	Complete
Belle Drive to Maggie Lane — Levelling	Complete
2021 Contract to Route 620 — Levelling	Complete
Route 108 to Junction of Main New Denmark/Mill Hill Road — Pulv/Double Seal	Complete
Route 335 to End of Designation — Reseal	Complete
Saint-André Road to Saint André Road (Loop) — Reseal	Complete
Junction of Ledge Road/Todds Point and Oak Haven Road to Ledge Road — Reseal	Complete
Ledge Road to End of Designation — Reseal	Complete
Ledge Loop Road to End of Designation — Reseal	Complete
Blackville Village Limit to South Renous Road — Levelling	Complete
	Roy Scenic Drive to Red Oak Drive — Reseal Roy Scenic Drive to Red Oak Drive — Reseal Route 420 to 2006 Reseal — Levelling Route 420 to 2006 Reseal — Pulv/Double Seal Beckwith Road to Harvey Road — Reseal End of Designation to Harvey Cross — Reseal Porter Cove Road to End of Designation — Reseal Carlisle Road to End of Designation — Levelling Carlisle Road to Highfield Road — Levelling Belle Drive to Carlisle Road — Levelling Barnettville Road to Gravel — Levelling Route 715 to Ferry Landing — Reseal Belle Drive to Maggie Lane — Levelling Route 108 to Junction of Main New Denmark/Mill Hill Road — Pulv/Double Seal Route 335 to End of Designation — Reseal Saint-André Road to Saint André Road (Loop) — Reseal Junction of Ledge Road/Todds Point and Oak Haven Road to Ledge Road — Reseal Ledge Road to End of Designation — Reseal

Main New Denmark Road	Route 380 to Junction of Salmonhurst Road/Klokkedahl Hill Road — Pulv/Double Seal	Complete
Maggie Lane	Tanya Avenue to Katie Avenue — Levelling	Complete
Marie Lane	Tanya Avenue to Katie Avenue — Levelling	Complete
McLeod Hill Road	Route 620 to Citation Drive — Levelling	Complete
Meadowview Court	Route 890 to End of Designation — Reseal	Complete
Middlesex Road	Sanitorium Road to Westmorland-Albert County Line — Second Seal	Complete
Middlesex Road	Albert-Westmorland County Line to Junction of Grub/Colpitts Road — Reseal	Complete
Montagne, de la Road	Route 17 to De La Grande-Rivière Road — Second Seal	Complete
Morgan Street	Fennell Drive to Valleyview Crescent — Reseal	Complete
Morrison Road	Beresford Town Limit to Route 315 — Second Seal	Complete
Murdock Road	Route 117 to End of Designation — Levelling	Complete
Murray Road	Middlesex Road to End of Designation — Reseal	Complete
Nicholas- Denys Road	Trois Cantons Road to End of Chipseal — Second Seal	Complete
Oak Haven Road	Route 170 to Todds Point Road — Second Seal	Complete
Osborne Corner Road	Route 910 to Junction of Tower Road/Dawson Road/Pine Glen Road — Pulv/ Double Seal	Complete
Pabineau Falls Road	Route 430 to Pabineau First Nation — Pulv/Double Seal	Complete
Parleeville Road	Route 880 to Mercer Settlement Road (0.430km inside Village of Norton) — Pulv/ Double Seal	Complete
Parleeville Road	Route 880 to Mercer Settlement Road (0.430km inside Village of Norton) –Reseal	Complete
Perry Loop Road	Route 134 to Route 134 (In Loop) — Reseal	Complete
Picadilly Road	2019 Contract towards Route 111 — Pulv/Double Seal	Complete
Pleasant Vale Road	Route 895 to Junction of Meadow Road/Hillside Road/W. Martin Road — Reseal	Complete
	I.	

Plumweseep Cross Road	Route 890 to Plumweseep Road — Reseal	Complete
Plumweseep Road	Route 114 to Knightville Road — Reseal	Complete
Point Aux Carr Road	Taylor Road Area toward Russell Road — Pulv/Double Seal	Complete
Poirier Road	Perry Road towards End of Designation — Reseal	Complete
Pomeroy Ridge Road	Route 735 to Route 730 — Reseal	Complete
Post Road	Junction of Rusagonis Road/Wilsey Road to Whittaker Road — Second Seal	Complete
Priceville Road	F. Price Road to Porter Cove Road — Reseal	Complete
Red Oak Drive	Route 115 to Gold Avenue — Reseal	Complete
Renaud Road	Route 134 to Gravel — Second Seal	Complete
Robertson Point Road	Route 105 to End of Designation — Reseal	Complete
Rosehill Road	Route 180 In Loop to Route 180 (Southwest to Northeast.) — Second Seal	Complete
Route 104	Day Brook #1 (D115) Area to Featherstone Road — Pulv/Double Seal	Complete
Route 105	Lower Caverhill Road to Nackawic Village Limit — Levelling	Complete
Route 105	Campbell Settlement Road to York/Carleton County Line — Levelling	Complete
Route 105	Brooks Bridge Road Area to Route 380 — Pulv/Double Seal	Complete
Route 105	Route 380 to de l'Érablière Road — Reseal	Complete
Route 107	5km from Ryan Brook toward Napadogan Lake Outlet — Second Seal	Complete
Route 108	2018 Contract to South Branch Renous River (S605) — Pulv/Double Seal	Complete
Route 113	Miscou Island Seawall Area to End of Designation — Pulv/Double Seal	Complete
Route 180	28 Mile Brook Area towards St. Quentin — Reseal	Complete
Route 255	Bérubé Road to Route 17 — Second Seal	Complete
Route 303	Route 11 to Maisonnette Village Limit — Reseal	Complete
Route 315	Morrison Road to Nigadoo Village Limit — Levelling	Complete
Route 315	Route 322 to Morrison Road — Reseal	Complete
Route 455	Route 450 to Moise Street — Reseal	Complete

Route 465	Route 470 to Route 116 — Reseal	Complete	
Route 470	Route 465 to Coal Branch River #1 (C472) — Reseal	Complete	
Route 470	Coal Branch River #1 (C472) to 2021 Second Seal — Pulv/Double Seal	Complete	
Route 470	2020 Contract to Indian House Road — Second Seal	Complete	
Route 490	Moncton City Limit to Ammon Road - Reseal	Deferred	Will be considered for future programs
Route 570	Route 107 to Black Brook Road — Reseal	Complete	
Route 570	Pelkey Farm Road to Landsowne Road Area — Pulv/Double Seal	Complete	
Route 595	Intersection of Route 605 toward NW Nackawic River #1 (N690) — Pulv/Double Seal	Complete	
Route 615	2020 Chipseal to Jewetts Mills — Pulv/Double Seal	Complete	
Route 617	Kingsley Road Area to Route 620 — Second Seal	Complete	
Route 635	Adams Road to Route 636 — Pulv/Double Seal	Complete	
Route 645	York/Sunbury County Line toward Tracy Village Limit — Reseal	Complete	
Route 690	Route 670 to Coy Road — Reseal	Complete	
Route 695	Route 710 to McConnachie Wharf Road — Second Seal	Complete	
Route 710	4km from Route 695 to Edwards Road Area — Second Seal	Complete	
Route 715	Cambridge Narrows Village Limit Sign to Cambridge Narrows Village Limit — Second Seal	Complete	
Route 725	Ash Brook (DX07) to End of Chipseal — Pulv/Double Seal	Complete	
Route 745	Basswood Ridge Road to Loon Bay Road — Second Seal	Complete	
Route 770	Red Rock Road to Lee Settlement Road — Second Seal	Complete	
Route 785	Black Meadow Brook Area to Red Rock Road — Levelling	Complete	
Route 845	Williams Road to Summerville Road — Levelling	Complete	
Route 880	Scott Road to Route 112 — Reseal	Complete	
Route 895	Centerline Overpass Route 1 to Kings/Albert County Line — Pulv/Double Seal	Complete	
Route 895	Kings/Westmorland County Line to Westmorland/Kings County Line — Pulv/ Double Seal	Complete	
Route 910	0.8km Before Smith Road to Osborne Corner Road — Second Seal	Complete	

Route 970	NB/NS Border to Port Elgin Village Limit — Levelling	Complete
Roy Scenic Drive	Route 115 to End of Designation — Reseal	Complete
Saint-André Road	Cap-Pelé Village Limit to Route 945 — Reseal	Complete
Salem Road	Route 885 to 2019 Contract — Second Seal	Complete
Scotch Lake Road	Start of Chipseal to Route 615 — Pulv/Double Seal	Complete
Second Lake Road	Route 820 to Junction of Brawley Road and First Lake Road — Second Seal	Complete
Sherrdon Crescent	Crabbe Mountain Road to Crabbe Mountain Road — Reseal	Complete
Sherwood Road	Hodgdon Road to Cosman Road — Second Seal	Complete
Sherwood Road	Cosman Road to Debec Road — Second Seal	Complete
Silverview Lane	Highfield Road to Tanya Avenue — Levelling	Complete
Sisson Settlement Road	2020 Contract to Tripp Settlement Road — Levelling	Complete
Smith Road	Edmundston City Limit to Davis Road — Reseal	Complete
Sommerset Lane	Highfield Road to Island View Drive — Levelling	Complete
Stultz Road	Beckwith Road to Steeves Settlement Road — Reseal	Complete
Sunset Court	Route 890 to End of Court — Reseal	Complete
Sutters Lane	Highfield Road to Island View Drive — Levelling	Complete
Tall Pine Street	Red Oak Drive to Roy Scenic Drive — Reseal	Complete
Tanya Avenue	Belle Drive to Maggie Lane — Levelling	Complete
Taylor Lane	Point Aux Carr Road to End of Designation — Levelling	Complete
Tessie Court	Route 101 to End of Designation — Reseal	Complete
Third Lake Road	Route 820 to Second Lake Road — Second Seal	Complete
Tweedie Brook Road	Route 11 towards Branche du Nord — Levelling	Complete

Union Settlement Road	Route 105 to End of Chipseal — Reseal	Complete
Upsalquitch River Road	Route 17 to End of Designation — Reseal	Complete
Valcour Road	Route 17 to Range 7 & 8 Road — Levelling	Complete
Valleyview Crescent	Plumweseep Cross Road to End of Designation — Reseal	Complete
Warren Road	Rexton Village Limit to End of Designation — Reseal	Complete
Welch Cove Road	Maces Bay Road to End of Designation — Levelling	Complete
Whittaker Road	Post Road to 2018 Contract — Second Seal	Complete
Will Blakney Road	Route 885 to End of Designation — Reseal	Complete
Woodland Drive	Rexton Village Limit to End of Designation — Reseal	Complete
Yoho Lake Road	Route 640 to End of Designation — Reseal	Complete

PROVINCIAL-MUNICIPAL HIGHWAY PARTNERSHIP

Formerly known as Municipal Designated Highway Program

ROAD NAME	DESCRIPTION	STATUS	COMMENT
St Peter Ave	St Simon St to Youghall Dr, curb & gutter/storm/paving (mill/seal), Bathurst	Complete	
Val D'Amours Road	Civic 1420 to Malauze Road, paving, Atholville	Complete	
Boul des Acadiens	Grading/paving one lane, Bertrand	Complete	
Rue Degrace	Curve to Village Limit, paving (pulverize/chipseal/seal), Maisonnette	Complete	
Rue Delagarde	Village Limit to Route 160, paving, Saint-Isidore	Complete	
King George Highway	Hanover to Old KGH, reconstruction, Miramichi	Complete	
King George Highway	Cove Road to French Fort Cove, storm sewer/curb & gutter, Miramichi	Complete	
King George Highway	French Fort Road towards Douglas Court, storm sewer/shoulder widening, Miramichi	Complete	
Centennial Ave West	Route 134 to west Village Limit, curb & gutter repair/paving (mill/seal), Rexton	Complete	
Rue Cote Nord	New perforated drain/paving, Saint-Louis-de-Kent	Deferred	Municipal request
Rue Champlain	Boul Dieppe to rue Gorveatte, paving, Dieppe	Deferred	Municipal request
Route 915	Bucket Hill to Route 114, shoulder reconstruction/swale paving, Alma	Deferred	Municipal request
Leonard Drive	Bryant Dr to Turner Court, new storm sewer/curb & gutter, Sussex	Complete	
Leonard Drive	Turner Court to Town Limit, storm sewer/curb & gutter, Sussex	Complete	
Guthrie Road	Culvert replacement, Norton	Complete	
Riverview Ave	Hillcrest Drive to Town Limit, paving, St. George	Deferred	Scope change
N/A	Drainage & brush cutting, Grand Manan	Complete	
Union Street	Neill Street to Clark Street, paving, Fredericton	Complete	
St Mary's Street	Bramble Way to Killarney Crescent, paving, Fredericton	Complete	
Hanwell Road	Burnham Ct to civic 780, paving, Fredericton	Complete	

Woodstock Road	Talmadge Court to Odell Avenue, paving, Fredericton	Complete	
Miramichi Road	Black Watch Avenue to Restigouche Road, paving, Oromocto	Complete	
Houlton Road	ulton Road Charlotte St to Poole St, storm sewer/curb & gutter, Woodstock Complete		
Main Street	Town Limit to Ouellette Street, new storm/curb & gutter/paving, Grand Falls	Complete	
Rue Victoria	Ave de l'Acadie to City Limit, paving, Edmundston	Complete	
Sunbury Drive	Oromocto River Bridge to Village Limit, paving, Fredericton Junction	Complete	
Waterside Drive	Route 695 towards Village Limit, second seal, Cambridge-Narrows	Complete	
River Valley Drive	Jordan Lane to Hillandale Road, curb & gutter/storm sewer, Grand Bay-Westfield	Complete	
Rue Notre Dame	Rue des Montagnes to rue Jeanne-Mance, paving, Kedgwick	Canceled	Municipal request
Rue Principale (Clair)	(Clair) civic 685 to civic 867, storm sewer/paving (2 base), Haut Madawaska	Deferred	Supply chain issues
Chemin de l'Eglise	Bridge E010 to Village Limit, pulv/double seal, Lac Baker	Complete	

GRADING

ROAD NAME	DESCRIPTION	STATUS	COMMENT
Route 105	Route 105, Brookside Drive Roundabout	Complete	
Route 117	Route 117 - Manuels Road to Sargent Road	Ongoing	Multi-Year Project
Brophy Road	Brophy Road - Embankment Repair	Deferred	Property acquisition delays
Route 116	Route 116 Road Elevation	Complete	
Creek Rd	Creek Rd/Cedarcamp/Waterford - Embankment Repair	Ongoing	Multi-Year Project
Drawlin Rd/ Old Upper Quaco/Route 820	Drawlin Rd/Old Upper Quaco/Route 820	Complete	
Route 845	Route 845/Norton Shore Rd/Worden Road	Complete	Work completed with revised scope
Chemin Du Camp Road	Just past campground - Embankment Repair	Deferred	Change in scope
Adair Road	Road Repair	Complete	
Ganong Road/ Peters Hill Road	Embankment Repair	Complete	
Route 11	Shediac River to Cocagne River - Final Connections (Grading, Paving, Signing & Lighting)	Complete	
Route 11	Murray Brook to Ward Road - Northbound Lanes Rehabilitation (Grading & Paving)	Complete	

BRIDGES

ID	DESCRIPTION	STATUS	COMMENT
E320	Edmundston-Madawaska Bridge (International)	Ongoing	Multi-Year Project
E475	Eel River #7, Route 275	Complete	
T077	Tardie Brook, Route 275	Complete	
L100	Lameque Shippagan, Route 113	Deferred	Supply chain issues
Y100	Yankee Brook #1, Route 490	Deferred	Property acquisition delays
K480	Kouchibouguac River #1 (Closed Lane) (Robichaud), Route 133	Ongoing	Multi-Year Project
N815/H505	Shaw Road	Deferred	Scope change
A390	Anagance River, Anagance Ridge Road	Complete	
H290	Harbour Bridge, Route 1 Phase 1- Carryover	Ongoing	Multi-Year Project
H290	Harbour Bridge, Route 1 Phase 2 (Multi-Year 2)	Ongoing	Multi-Year Project
N105	Nashwaak River #2 (Marysville), Bridge Street	Ongoing	Multi-Year Project
N110	Nashwaak River #3 (Penniac), River Road	Ongoing	Multi-Year Project
S703	Springhill Brook, Route 102	Deferred	Property acquisition delays
A495	Channel Bridge (Mactaquac), Mactaquac Road	Ongoing	Multi-Year Project
C388	Clarks Mill Pond (Closed Lane) (East Branch Nackawic, Route 104	Ongoing	Multi-Year Project
F470	Florenceville Bridge (Rte. 130), Route 100 Phase 3- Carryover	Complete	
F470	Florenceville Bridge (Rte. 130), Route 100 Phase 4 – (Multi-Tear 2)	Ongoing	Multi-Year Project
R215	Reversing Falls, Route 100	Deferred	Property acquisition delays
N665	Anderson Bridge, Route 8 Foundations & Steel Superstructure (Carryover)	Complete	
N665	Anderson Bridge, Route 8 Deck & Approaches (Multi-Year, 3 Year)	Deferred	Tendering delays

C244	Centennial Bridge, Route 8 & 11 Phase 4 - Substructure Rehabilitation (Carryover)	Ongoing	Multi-Year Project
C244	Centennial Bridge, Route 8 & 11 Phase 5 - Substructure Rehabilitation (Carryover)	Ongoing	Multi-Year Project
C244	Centennial Bridge, Route 8 & 11 Phase 6 - Utility Ducts	Ongoing	Multi-Year Project
C244	Centennial Bridge, Route 8 & 11 Phase 7 - Deck (South Approach to Pier 7) (Multi- Year, 2 Year)	Ongoing	Multi-Year Project
N070	Nash Creek No. 1, Route 134	Ongoing	Multi-Year Project
P377	Petitocodiac Bridge, Route 114, Channel Construction & Roadway Connections (Carryover)	Ongoing	Multi-Year Project
C580 & C581	Coles Island, Route 10 (North & South Structures)	Ongoing	Multi-Year Project
B270	Beaver Brook #1, Route 114	Ongoing	Multi-Year Project
K200	Kennebecasis #24, Route 114 (Multi-Year 2)	Ongoing	Multi-Year Project
P675	Pollett River #10, Route 114 (Multi-Year 2)	Ongoing	Multi-Year Project
P700	Porcupine Brook, Route 645 (Multi-Year 2)	Ongoing	Multi-Year Project
S081	Salmon River #1, Route 10 (Multi-Year 3)	Ongoing	Multi-Year Project
N780	Odellach River #1, Route 109 (Carryover)	Complete	
C468	Clinch Brook #3, Route 645	Complete	
V300	Vaughan Creek Covered Bridge Irish River #1, Big Salmon River Road (Carryover)	Complete	
	1	1	

LARGE CULVERTS

ID	DESCRIPTION	STATUS	COMMENT
WD10	Breau Creek Upper Branch Culvert #1 (Memramcook), Route 2	Complete	
RA19	Rogers Brook Culvert #1 (Rogers Brook), Route 180	Complete	
RB12	South Branch Ramsay Brook Culvert #2, Route 180	Complete	
GB11	Carters Brook Culvert #3 (Bathurst), Route 11	Complete	
GB27	North Branch Middle River Culvert, Route 180	Complete	
L224	Wooden Box Culvert Replacement, Route 485	Complete	
AJ06	Culvert #10 (Edgetts Landing/Hopewell, Route 114	Complete	
QE32	Culvert #6, Route 123	Complete	
QB17	Route 112	Complete	
QG02	Route 102 (Sucker Brook)	Deferred	Property acquisition delays
QG05	Route 102 (Tyng Brook)	Deferred	Property acquisitions delays
QW05	Parks Brook Culvert #1 (Wiggins Cove), Route 105	Complete	
Unnamed	Prince of Wales Road	Deferred	Ineligible for Federal Funding
Unnamed	Sorrell Ridge Road	Deferred	Scope change
DF05	Tributary to West Branch Mcdougall Inlet, Route 785	Complete	
TC06	Broad Road Culvert #2 (Geary), Broad Road, Chemin	Complete	
YD26	Culvert #6 (Burtts Corner), Route 104	Complete	
Unnamed	Parlee Brook Road	Complete	
WW05	Culvert #1 (Port Elgin), Route 16	Deferred	Supply chain issues
Unnamed	Route 108	Deferred	Environmental permitting delays
Unnamed	Kintore Road	Deferred	Property acquisition delays

Unnamed	Route 190	Deferred	Property acquisition delays
Unnamed	Route 105	Complete	
DV05	Culvert #1 Red Rock, Route 785	Complete	
VL02	Culvert #3 Nictau, Route 385	Deferred	Property acquisition delays
KR23 (WC42)	Culvert #36, Route 11	Complete	
KR24 (WC43)	Culvert #37, Route 11	Complete	
KR01 (WC48)	Weldon Creek Culvert	Complete	
KX03 (WC34)	Culvert #26, Route 11	Complete	
KX30 (WC32)	Culvert #35, Route 11	Complete	

FERRY PROJECTS

ROAD NAME	DESCRIPTION	STATUS	COMMENT
N465	North Head Wharf & Ferry Landing - Wharf Repairs	Complete	
H780	Ingalls Head Ferry Landing - Wharf Repairs	Deferred	Supply chain issues
F95	Peninsula Princess Ferry - Millidgeville - Annual Refit	Complete	
F99	William Pitt II Ferry - Gondola Point - Dry Dock Inspection & Refit	Complete	
F85	Gagetown Ferry - Dry Dock Inspection & Refit	Deferred	Tender to be re-issued
F07	Millidgeville Wharf & Landing - Wharf Renewal	Deferred	Supply chain issues
F08	Summerville Wharf & Landing - Wharf Renewal	Complete	

Notable Programs

In consideration of our infrastructure challenges, the department is planning for significant investments over the next three years (fiscal 2023-2024, 2024-2025, and 2025-2026). The items below describe the notable programs that have a provincial spend of \$5 million or greater. The 3-Year Capital Plan is adjusted annually. To view notable programs and projects that have been completed or ongoing from 2022-23, please see the **2022 original release**. Please note that any notable projects of \$5 million or greater are also in bold under the Planned Capital Projects section of this document.

PAVING	3 YEAR ESTIMATE:
PROJECT CATEGORY: PRESERVE/ MAINTAIN	\$290 MILLION
Project summary	Rehabilitate asphalt surface to improve safety and reliability.
Business value	The asphalt program will help improve the condition of the overall network at the lowest cost over the life cycle of that asset.

CHIPSEAL	3 YEAR ESTIMATE:
PROJECT CATEGORY: PRESERVE/MAINTAIN	\$118 MILLION
Project summary	Rehabilitate chipseal surface to improve safety and reliability.
Business value	The chipseal program will help improve safety and improve the condition of the overall network at the lowest cost over the life cycle of the asset.

BRIDGES	3 YEAR ESTIMATE:
PROJECT CATEGORY: PRESERVE/MAINTAIN	\$403 MILLION
Project summary	Replace/Rehabilitate bridges on provincial designated highways that have become structurally deficient and/or functionally obsolete. Design options for the new bridges or rehabilitation options will consider lifespan, maintenance requirements, site suitability and costs, while meeting standards of the Canadian Bridge Code. This group of spending includes all bridge work including specific bridge projects listed below.
Business value	Bridges form the backbone of our highway network and provide for the safe movement of people and goods, in support of our overall economy. Various bridge projects are receiving federal funding.

LARGE CULVERTS	3 YEAR ESTIMATE
PROJECT CATEGORY: PRESERVE/MAINTAIN	\$55 MILLION
Project summary	Replace/Rehabilitate large culverts on provincial designated highways that have become structurally deficient. Design options for a new culvert or rehabilitation options will consider lifespan, maintenance requirements, site suitability, and costs.
Business value	Culverts are a critical component of a highway network, and provide for the movement of people and goods, in support of our overall economy. Various culvert projects are receiving federal funding.

GRADING - GRAVEL ROADS	3 YEAR ESTIMATE	
PROJECT CATEGORY: PRESERVE/MAINTAIN	\$15 MILLION	
Project summary	The intent of the budget is to provide capital funding to improve the condition of the gravel road network.	
Business value	This funding helps ensure roads remain passable to industry, school buses and residents on low volume roads.	

PROVINCIAL-MUNICIPAL HIGHWAY PARTNERSHIP	3 YEAR ESTIMATE:
PROJECT CATEGORY: PRESERVE/MAINTAIN	\$60 MILLION
Project summary	Capital improvements to provincially designated highways within municipalities.
Business value	Maintain existing infrastructure and resurfacing existing highways with municipal cost-sharing on various projects.

Planned Capital Projects 2023 – 2024

PAVING ARTERIALS

ROUTE 1 — ROUTE 99

ROAD NAME	DESCRIPTION	LENGTH (KM)
Route 8	Big Eskedelloc River (B438) Area to Northumberland/Gloucester County Line - Minor Rehab	5.8
Route 8	MRDC to Saint John River Bridge (P870) - Eastbound + Westbound - Minor Rehab	9.9
Route 8	Arbour Lane Area to McGivney Junction CNR Overpass (M204) - Reconstruction	4.1
Route 10	Thompson Road to Route 870 - Reconstruction	4.3
Route 10	Immigrant Road Area toward Route 116 - Reconstruction	4.4
Route 10	2021 Contract toward Minto Village Limit - Reconstruction	3.3
Route 11	Route 8 to Bathurst Viaduct Bridge (B189) - Major Rehab	2.9
Route 11	Des Bouleaux Street to Blanchard Road - Major Rehab	4.4
Route 11	Nigadoo River (N310) Area to Rue de la Gare - Minor Rehab	4.7
Route 11	Nigadoo River (N310) Area to Rue de la Gare - Major Rehab	5.3
Route 11	Burntland Road Area toward McKenzie Road Area - Major Rehab	2.6
Route 11	Kouchibouguac River No. 1.5 (K455) toward Laketon Road - Major Rehab	3.9
Route 11	Laketon Road toward Kent County Line - Major Rehab	2.9
Route 11	Laketon Road toward Kent County Line - Minor Rehab	2.2
Route 15	Kouchibouguac River No.1.5 (K485) to Route 950 Interchange - Major Rehab	3.1
Route 15	Begin of Four Lane toward Route 132 (Westbound) - Major Rehab	2.9
Route 16	Main Street Area to Cherry Burton Road Area - Minor Rehab	3.0
Route 16	Riley Road Area to Upper Cape Road - Major Rehab	3.4
Route 17	Robinson Brook (R465) Area toward Michaud Road - Minor Rehab	4.6
Route 17	Robinson Brook (R465) Area toward Michaud Road - Minor Rehab	2.4

PAVING COLLECTORS

ROUTE 100 - ROUTE 199

ROAD NAME	DESCRIPTION	LENGTH (KM)
Route 102	Dexter Road Area to Route 2 Interchange Area - Reconstruction	2.4
Route 108	Sisson Ridge Road Area to Route 385 - Reconstruction	2.6
Route 109	2020 Contract to Route 395 Reconstruction	1.9
Route 111	Gardner Creek (G100) to Baines Brook (B045) - Reconstruction	4.6
Route 113	Miscou Harbour Road Area to Jules Road Area - Reconstruction	3.0
Route 114	Hillsborough Village Limit to Stoney Creek Road - Minor Rehab	7.0
Route 117	Daigle Road to 2015 Contract - Major Rehab	5.0
Route 121	Guthrie Road Area to Route 855 - Reconstruction	3.0
Route 126	Route 480 Area to Kouchibouguac River (K475) - Reconstruction	2.4
Route 130	Lane Road Area toward Hydroline - Major Rehab	1.2
Route 134	Bouctouche Town Limit to des Boudreau Road - Major Rehab	4.1
Route 148	Route 107 to McKinnon Road - Major Rehab	3.3
Route 165	Fort Meductic Area to Meductic Village Limit - Major Rehab	4,3
Route 180	Ottawa Road Area toward Gloucester/Restigouche County Line - Major Rehab	3.0
Route 180	Ottawa Road Area toward Gloucester/Restigouche County Line - Minor Rehab	5.8

PAVING LOCALS

ROUTE 200 - ROUTE 999 AND NAMED ROADS

ROAD NAME	DESCRIPTION	LENGTH (KM)
Route 215	Collins Road Area to Lac Baker Village Limit - Minor Rehab	2.8
Route 313	St-Pierre Street Area to Route 113 - Minor Rehab	5.7
Route 350	Route 135 to R Breeze Road Area - Reconstruction	4.2
Route 350	Sutherland Lane Area toward Sewel Lane - Reconstruction	2.5
Route 535	Pine Crest Road Area to Route 134 - Reconstruction	7.0
Route 620	Orchard Lane Area to Currieburg Road - Reconstruction	6.2
Route 790	County Line Road toward Campbell Road Area - Reconstruction	4.8
Route 885	Route 2 Ramps to Manhurst Cross Road Area - Reconstruction	2.6
Route 905	Westmorland/Albert County Line Area to Clarence Road Area - Reconstruction	2.5
Canada Street	Fredericton City Limit to Route 148 Intersection - Conversion Second Seal	9.2
Grand-Digue Road	Route 530 to Route 530 (North to South) - Reconstruction	1.6
Greenview Drive	Route 2 On Ramp Area to Caddie Drive Asphalt - Major Rehab	0.5
Juniper Road	Route 107 to Juniper Brook Road Asphalt - Reconstruction	2.0
Juniper Road	Route 107 to Juniper Brook Road - Conversion Pulverize/Chip	1.6

CHIPSEAL

ROAD NAME	DESCRIPTION	LENGTH (KM)
Acton Road	Begin of Designation to Route 105 - Second Seal	2.0
Agnew Street	Highfield Road to Island View Drive - Reseal	0.1
Alexander Drive	Route 101 to Reicker Avenue - Reseal	0.5
Alison Street	Gallagher Road to Kelly Street - Levelling	0.1
Amber Ridge Court	Homestead Road to End of Designation - Reseal	0.4
Anagance Ridge Road	Route 1 to Knightville Road - Pulv/Double Seal	6.4
Aspen Lane	Highfield Road to Island View Drive - Reseal	0.1
Back Tracy Road	Tracy Village Limit to End of Designation - Pulv/Double Seal	2.4
Back Tracy Road	Tracy Village Limit to End of Designation - Reseal	2.7
Beaverbrook Road	Route 530 to End of Designation - Reseal	0.4
Belle Drive	Highfield Road to End of Designation - Reseal	0.5
Bloomfield Ridge South Road	Heritage Road to End of Chipseal - Second Seal	7.1
Boyne Road	Route 101 to End of Chipseal - Reseal	8.2
Bradley Court	Parlee Drive to End of Cul-de-sac - Levelling	0.1
Briggs Corner Road	Route 116 to Chipman Village Limit - Reseal	1.8
Brook Street	Country View Drive to Kelly Street - Levelling	0.1
Brydges Street	Pointe-du-Chene Road to End of Designation - Pulv/Double Seal	0.6
Buckley Settlement	Westmorland/Kings County Line to Anagance Ridge Road - Second Seal	4.6
Burnside Road	Port Elgin Village Limit to End of Designation - Reseal	0.8
California Settlement Road	Route 375 to Butler Road - Reseal	7.1
Campbell Settlement Road	Nackawic Town Limit toward Stairs Hill Road - Second Seal	6.5
Canobie Road	End of Public Road to Route 340 - Second Seal	1.0
Chaplin Island Cross Road	Northwest Road to Route 430 - Reseal	1.3
Cherryvale Road	Route 112 to End of Chipseal - Reseal	7.5
Christie Road	Route 128 to Hiltz Road - Reseal	0.3

Church Street	Pointe-du-Chene Road to End of Chipseal - Pulv/Double Seal	0.3
Country View Drive	Hall Road to Jennie Road - Levelling	0.8
Courtney Street	Highfield Road to Katie Avenue - Reseal	0.4
Crabbe Mountain Road	Central Hainesville Road to End of Designation - Second Seal	1.1
Cranberry Head Road	Route 790 to End of Designation - Reseal	1.1
Creek Road	Route 880 to Route 890 - Reseal	10.2
Darlene Drive	Brown No. 1 Road to Westhaven Place Road - Reseal	0.5
de l'École Lane	Route 530 to Route 530 (Loop) - Reseal	2.4
Declaration Drive	Independence Street to End of Designation - Levelling	0.4
des Lavoie Road	Edmundston City Limit to du Pouvoir Road - Reseal	3.0
Dillman Road	Route 770 to Junction of Canal/Maxwell Road - Levelling	0.9
Drurys Cove Road	Riverview Drive East to Route 865 - Levelling	13.9
Ellen Lane	Hazen Drive to Stirling Drive - Levelling	0.3
Enniskillen Road	Route 101 to End of Designation - Reseal	3.2
Enterprise Road	2022 Contract toward End of Designation - Pulv/Double Seal	3.5
Enterprise Road	2021 Contract toward End of Designation - Second Seal	4.5
Four Roads Road	Pallot Road to Tracadie Municipal Limits - Pulv/Double Seal	4.1
Freedom Street	Liberty Lane to End of Designation - Levelling	0.6
Frigault Road	Route 134 to Kouchibouquac Park Boundary - Second Seal	2.6
Gallagher Road	Katherine Drive to Hillcrest Drive - Levelling	0.4
Gallaway Drive	Gallagher Road to Spruce Road - Levelling	0.1
Halcomb Road	Route 420 to 2006 Reseal	4.3
Halcomb Road	Route 420 to 2006 Reseal	1.8
Hambrook Point Road	McNeil Street to End of Designation - Reseal	1.1
Hazen Drive	Clara Drive to Leeland Way - Levelling	0.8
Highfield Road	Carlisle Road to End of Designation - Reseal	2.2
Hillcrest Drive	Gallagher Road to Spruce Road - Levelling	0.1

THE B. I	Pouts 139 to Christia Bond Bossel	0.7
Hiltz Road	Route 128 to Christie Road - Reseal	0.7
Howe Avenue	Alexander Drive to Alexander Drive (West to East) - Reseal	0.5
Independence Street	Route 148 to Freedom Street - Levelling	0.4
Island View Drive	Carlisle Road to Highfield Road - Reseal	2.2
James Street	Belle Drive to Carlisle Road - Reseal	0.3
Jardine Street	Barnettville Road to Gravel - Reseal	0.2
Jennie Road	Kelly Street to Country View Drive - Levelling	0.1
Juniper Road	Route 107 to Juniper Brook Road -Pulv/Double Seal	0.6
Katherine Drive	Country View Drive to Gallagher Road - Levelling	0.3
Katie Avenue	Belle Drive to Maggie Lane - Reseal	1.4
Kelly Street	Hall Road to Jennie Road - Levelling	0.9
Kenneth Street	Reicker Avenue to Alexander Drive - Reseal	0.6
Kingsley Road	2021 Contract to Route 620 - Reseal	10.2
Kinney Road	Back California Settlement Road to California Settlement Road - Reseal	1.2
Kintore Road	Kintore Tower Road Area to Intersection of Kincardine Road and Muniac Road - Levelling	10.0
Klokkedahl Hill Road	Route 108 to Junction of Main New Denmark/Mill Hill Road - Second Seal	3.3
Lakeside Drive	Stirling Drive to End of Designation - Levelling	0.4
Lapins, des	Route 530 to Route 530 (Loop) - Reseal	2.1
Leckey Road	Route 116 to Briggs Corner Road - Reseal	2.8
Leeland Way	Hazen Drive to Hannah Crescent Area - Levelling	0.8
Lepreau Falls Road	Route 175 to Charlotte/Saint John County Line - Reseal	0.6
Liberty Lane	Route 148 to Freedom Street - Levelling	0.4
Line Road	Route 115 to End of Designation - Levelling	0.5
Little Salmon River Road	Fundy Trail connector - Fog Seal	10.4
Lockstead Road	Blackville Village Limit to South Renous Road - Reseal	6.6
Maces Bay Road	Route 790 to Route 790 - Reseal	5.2

Maggie Lane	Tanya Avenue to Katie Avenue - Reseal	0.2
Main New Denmark Road	Route 380 to Junction of Salmonhurst Road/Klokkedahl Hill Road - Second Seal	2.9
Mallais Road	Route 135 to End of Designation - Reseal	3.1
Manor Road	Kelly Road to St. George Town Limits - Pulv/Double Seal	0.8
Marie Lane	Tanya Avenue to Katie Avenue - Reseal	0.2
Martial-Hébert Road	Route 530 to End of Designation - Reseal	0.4
McDonald Road	Tweedie Brook Road to End of Designation - Reseal	0.2
McLeod Hill Road	Route 620 to Citation Drive - Reseal	0.9
McMinn Road	Route 760 to Rollingdam Road - Levelling	3.6
McNeil Street	Route 8 to End of Designation - Reseal	1.4
McSorley Road	Penniac Road to End of Designation - Reseal	0.7
Memory Lane	Penniac Road to End of Designation - Reseal	0.8
Meredith Street	Stirling Drive to Jenkins Drive - Levelling	0.2
Monseigneur Martin West Road	Saint-Quentin Town Limit to Range 5 & 6 Road - Reseal	7.8
Muniac Road	Route 105 to Junction of Kincardine/Kintore Road - Levelling	2.5
Murdock Road	Route 117 to End of Designation - Reseal	1.9
Nashwaak Road	Route 148 to End of Designation - Reseal	3.2
Nauwigewauk Loop Road	Route 100 in Loop to Route 100 (North to South) - Pulv/Double Seal	1.0
Nicolas Road	Route 135 to End of Designation - Reseal	0.7
North Black River Road	Route 117 to End of Designation - Pulv/Double Seal	6.2
North Tetagouche Road	Woodland Drive to End of Designation - Levelling	4.6
Noye Road	Mann Road to End of Designation - Reseal	2.1
O'Donnell Road	Route 11 to End of Designation - Levelling	0.4
Old Berry Mills Road	Route 128 to End of Designation - Reseal	0.6
Old Route No.128 Road	End of Designation to End of Designation - Reseal	0.6
Old St. Andrews Road	Route 770 to Manor Road - Pulv/Double Seal	0.8
O'Leary Road	Route 101 to End of Chipseal - Reseal	2.5
	-	

Osborne Corner Road	Route 910 to Junction of Tower Road/Dawson Road/Pine Glen Road - Second Seal	5.3
Pabineau Falls Road	Route 430 to Pabineau First Nation - Second Seal	2.0
Parlee Drive	Hazen Drive to Bradley Court - Levelling	0.2
Parleeville Road	Route 880 to Mercer Settlement Road (0.430km inside Village of Norton) - Second Seal	6.7
Peltoma Settlement Road	Back Tracy Road to End of Chipseal - Reseal	1.8
Penniac Road	End of Asphalt to End of Chipseal - Reseal	8.2
Pepperwood Court	Darlene Drive to End of Designation - Reseal	0.2
Picadilly Road	2019 Contract toward Route 111 - Second Seal	4.2
Point Aux Carr Road	Taylor Road Area toward Russell Road - Second Seal	3.5
Poirier Road	Route 303 to End of Designation - Reseal	1.4
Poirier Street	Route 530 to End of Designation - Reseal	0.5
P'tit Fred Road	Route 530 to End of Designation - Reseal	0.2
Quai-Cap-Cocagne Road	Route 530 to End of Designation - Reseal	0.6
Railway Avenue	Pointe-du-Chene Road to End of Designation - Pulv/Double Seal	0.4
Reicker Avenue	Route 101 to Alexander Drive - Reseal	0.8
Route 104	Howard Brook Road Area to Day Brook #1 (D115) Area - Pulv/Double Seal	6.6
Route 104	Day Brook #1 (D115) Area to Featherstone Road - Second Seal	6.5
Route 105	Lower Caverhill Road to Nackawic Village Limit - Reseal	6.1
Route 105	Campbell Settlement Road to York/Carleton County Line - Reseal	10.3
Route 105	Brooks Bridge Road Area to Route 380 - Second Seal	1.6
Route 108	2018 Contract to South Branch Renous River (S605) - Second Seal	3.0
Route 111	Hammond River Bridge (H225) to Sussex Corner Village Limit - Reseal	14.5
Route 113	Miscou Island Seawall Area to End of Designation - Second Seal	2.0
Route 113	Vibert Road Area to 2022 Pulverizing Contract - Reseal	0.7
Route 122	Route 540 to Canada-USA Border - Levelling	11.0

Route 385	Gravel Road Area to Tobique River Bridge (T405) - Reseal	8.2
Route 415	Lake Brook Area (L050) to Route 420 - Reseal	8.3
Route 470	Coal Branch River #1 (C472) to 2021 Second Seal - Second Seal	3.7
Route 485	de la Traverse Road to Route 126 - Reseal	8.1
Route 550	Brookville Road to Good Corner Road Area - Levelling	7.2
Route 570	Pelkey Farm Road to Lansdowne Road Area - Second Seal	3.7
Route 570	Black Brook Road to Pelkey Farm Road Area - Pulv/Double Seal	2.9
Route 595	Intersection of Route 605 toward NW Nackawic River #1 (N690) - Second Seal	2.7
Route 595	2022 Contract to Grant Brook (G485) - Pulv/Double Seal	2.8
Route 610	Route 105 to Intersection of Route 615 - Levelling	1.1
Route 610	Route 105 to Intersection of Route 615 - Pulv/Double Seal	6.7
Route 615	2020 Chipseal to Jewetts Mills Road Area - Second Seal	4.1
Route 625	Hughes Brook (YU03) Area to York-Northumberland County Line - Reseal	6.7
Route 635	Lake Road to Depot Road - Levelling	4.2
Route 635	Adams Road to Route 636 - Second Seal	8.7
Route 636	Route 635 to Hazen Lane - Pulv/Double Seal	4.8
Route 725	Junction of Route 735/Route 740 to Ash Brook (DX07) - Reseal	10.7
Route 725	Ash Brook (DX07) to End of Chipseal - Second Seal	6.2
Route 750	Route 170 to Maxwell Crossing Road - Reseal	4.2
Route 785	Black Meadow Brook Area to Red Rock Road - Reseal	5.3
Route 845	Williams Road to Summerville Road - Reseal	12.2
Route 870	Route 875 to Route 124 - Second Seal	6.8
Route 890	Kings/Westmorland County Line to Petitcodiac Village Limit - Pulv/Double Seal	4.7
Route 895	Kings/Westmorland County Line to Westmorland/Kings County Line - Second Seal	0.8
Route 895	Centerline Overpass Route 1 to Kings/Albert County Line - Second Seal	4.7
Route 915	New Horton Creek No. 1 to Newfoundland Creek - Levelling	12.2

Route 970	NB/NS Border to Port Elgin Village Limit - Reseal	9.6
Saint-Norbert Road	End of Gravel to West Branch Back Road - Reseal	4.7
Saulnier Road	Route 115 to End of Designation - Levelling	0.4
Scotch Lake Road	Start of Chipseal to Route 615 - Second Seal	6.3
Scotchtown Road	Route 690 toward Back Road - Reseal	4.9
Shaeffer Road,	Homestead Road to End of Designation - Reseal	0.7
Sheila Street	Hiltz Road to Christie Road - Reseal	0.4
Shepody Road	Fundy Trail connector - Fog Seal	18.2
Silverview Lane	Highfield Road to Tanya Avenue - Reseal	0.2
Sisson Settlement Road	2020 Contract toward Tripp Settlement Road - Reseal	6.1
Sommerset Lane	Highfield Road to Island View Drive - Reseal	0.1
Sormany Road	Lugar Road Area to Trois Cantons Road Area - Pulv/Double Seal	4.0
South Shediac River Road	Shediac River Road to Lemenager Road - Levelling	4.0
Station Loop Road	Darlings Island Road to Route 100 - Pulv/Double Seal	1.4
Streamside Court	Darlene Drive to End of Designation - Reseal	0.1
Sutters Lane	Highfield Road to Island View Drive - Reseal	0.1
Tanya Avenue	Belle Drive to Maggie Lane - Reseal	1.4
Taylor Lane	Point Aux Carr Road to End of Designation - Reseal	0.5
Tweedie Brook Road	Route 11 toward Branche du Nord Road - Reseal	8.1
Upsalquitch River Road	Route 17 to End of Designation - Reseal	10.8
Welch Cove Road	Maces Bay Road to End of Designation - Reseal	2.4
Weldfield Collette Road	Route 11 to 2019 Pulverizing Contract - Levelling	4.2
Westhaven Place Road	Brown No. 1 Road to Darlene Drive - Reseal	0.3
Wheaton Settlement Road	Scott Road to McKinnon Road - Pulv/Double Seal	3.8
Whittaker Road	Route 101 to End of Chipseal - Reseal	1.5
Young Street	Route 8 to McNeil Street - Reseal	0.3

GRADING

ROAD NAME	DESCRIPTION	LENGTH (KM)
Brophy Road	Embankment Repair	0.3
Chemin du Camp	Chemin du Camp Embankment Repair	0.3
Creek Road	Creek Road Embankment Site 282	0.4
Creek Road	Creek Road Embankment Site 292	0.3
Route 11	Route 11 Kouchibouguac River to MacKenzie Road - Rumble Strips	25.0
Route 11	Route 11, Southside Cocagne Sud Interchange to Cocagne River - Northbound Lanes Rehabilitation (Grading & Paving)	4.5
Route 11	Route 11, Shediac River To Babineau Road - Northbound Lanes Rehabillitation (Grading & Paving)	3.0
Route 11	Route 11, Babineau Road To Southside Cocagne Sud Interchange - Northbound Lanes Rehabilitation (Grading & Paving)	3.0
Route 117	Manuels Rd Area to Sargent Rd Area	4.2
Route 144	Route 144 Slope Stabilization near G605	0.1
Route 420	Route 420, Route 425 To Halcomb Rd Various Locations (Slope Stabilization)	0.6
Route 895	Route 895 Portage Vale Slope Repair	0.4
Route 910	Route 910 Caledonia Mountain Area Slope Failure	0.8
Smith Road	Smith Road Raising	0.5
Sunset Valley Road	Sunset Valley Road Raising	0.4

^{*}Projects in bold have a spend of \$5 million or greater

PROVINCIAL-MUNICIPAL HIGHWAY PARTNERSHIP

Formerly known as Municipal Designated Highway Program

ROAD NAME	DESCRIPTION	MUNICIPALITY	LENGTH (KM)
B Street	B Street, Carson Drive to Route 15 ramp, paving	Moncton	0.1
Boudreau Road	Chemin des Boudreau, Route 11 to village limit, drainage/ pulverize/double seal	Bertrand	2.5
Caledonia Mountain Road	Caledonia Mountain Road, level & reseal	Riverside-Albert	0.2
Campbell Drive	Campbell Drive, Hampton Road to Millenium Drive, storm sewer/culvert repairs/paving	Rothesay	1.1
Carson Drive	Carson Drive, Mapleton Road to B Street, paving	Moncton	0.3
Cherry Hill Road	Cherry Hill Road, Route 715 to village limit, pulverize/double seal	Cambridge-Narrows	2.9
Cougle Road	Cougle Road, paving	Sussex Corner	0.2
Davis Road	Chemin Davis, curb & gutter	Riviere-Verte	0.8
de l'Église Road	Chemin de l'Eglise, Bridge E010 to village limit, second seal	Lac Baker	7.5
de l'Église Road	Chemin de l'Eglise, Route 255 to east village limit, curb & gutter	Saint-Andre	0.4
de l'Église Road	Chemin de l'Eglise, Route 255 to east village limit, paving	Saint-Andre	0.4
Forestdale Road	Forestdale Road, level & reseal	Riverside-Albert	0.7
Guthrie Road	Guthrie Road, Upper Midland Road to village limit, leveling	Norton	2.3
Guthrie Road	Guthrie Road, Upper Midland Road to village limit, reseal	Norton	2.3
Leonard Drive	Leonard Drive, Bryant Drive to Turner Court, paving	Sussex	0.2
Leonard Drive	Leonard Drive, Turner Court to town limit, paving	Sussex	0.5
Leonard Drive	Leonard Drive, paving	Sussex Corner	0.4
Main Street	Main Street (near St Thomas Aquinas Church), retaining wall repair	Plaster Rock	-
Principale Street	Route 144 to Sirois Road, Paving	Saint-Anne-de Madawaska	2.4
Marven Road	Marven Road, Route 124 to Belleisle Road, leveling	Norton	3.5
Memramcook Est Road	Chemin Memramcook Est, chemin Aboujagane to chemin Lac, paving	Memramcook	1.9
Mercer Settlement Road	Mercer Settlement Road, Route 124 to Parleeville Road, reseal	Norton	5.6

Route 17	Rue Canada, town limit to rue Gagnon, paving	Saint Quentin	1
		-	
Route 102	Lincoln Road, Wilsey Road to Trail, upgrading	Fredericton	0.7
Route 102	Waasis Road, OFN intersection upgrade	Oromocto	0.3
Route 103	Houlton Road, Charlotte Street to Poole Street, paving	Woodstock	0.3
Route 105	Civic 8995 Main Street to the Municipal limit	Florenceville-Bristol	2.1
Route 105	Town limit to Route 605, paving	Nackawic	0.9
Route 106	Queens Road, Civic 388 to Route 935, paving	Sackville	1.9
Route 106	Rue Champlain, City limit (Halls Creek) to ave Acadie, paving	Dieppe	0.9
Route 106	Main Street, Village limit to civic 4865, storm sewer/paving	Dorchester	0.4
Route 106	Chemin Royal, chemin du Lac to chemin Buttes des Richards, storm sewer/paving	Memramcook	1.7
Route 130	Portage Road, Chapel Street to Assomption Cemetery, storm sewer/curb & gutter/paving	Grand Falls	1
Route 134	Rue Principale, village limit to rue Soleil Couchant, storm sewer/curb & gutter/paving	Saint-Louis-de-Kent	1.3
Route 145	Rue Saint-Paul, west village limit to rue Lanteigne, catch basin replacement/repair	Bas-Caraquet	-
Route 161	Rue Principale (Clair), civic 685 to civic 867, paving	Haut Madawaska	0.9
Route 165	Temple Road to Route 2, ditching/shoulder restoration	Meductic	1.0
Route 177	River Valley Drive, Hammond Road to Ballentine Place, curb & gutter/storm sewer	Grand-Bay Westfield	0.4
Route 189	King George Highway, Cove Road towards Douglas Court, paving	Miramichi	2.3
Route 215	Village limit to Route 120, paving	Lac Baker	0.6
Route 280	Rue Arseneault, rue Splude to rue LeBlanc, paving	Eel River Dundee	2.0
Route 313	Rue Principale, rue du Pecheur Nord to rue du Ruisseau, paving	Lameque	0.3
Route 4	Saunders Street, Poplar Street to Vanceboro Road, storm sewer/curb & gutter	McAdam	0.2
Route 855	Village limit to village limit, leveling	Norton	2.4
Route 970	Shemogue Road, Birch Street to roundabout, storm sewer/curb & gutter	Port Elgin	0.2
Saint Olivier Road	Chemin Saint Olivier, rue Principale to village limit, paving	Saint-Louis-de-Kent	0.2

Union Street	Union Street, Route 10 to Upton Street, paving	Minto	0.3
Upton Street	Upton Street, Union Street to village limit, paving	Minto	1.7
Whitetail Drive	Whitetail Drive, culvert reset, level & reseal	Tracy	3.5

BRIDGES

ROAD	DESCRIPTION
Mactaquac Road	Approach Channel Bridge - Multi Year
Route 101	Baker Brook Culvert #3
Route 114	Beaver Brook # 1
Route 8, Route 11	Centennial Bridge Phase 7
Route 8, Route 11	Centennial Bridge Phase 8 - Multi Year
Route 8, Route 11	Centennial Bridge Phase 5
Route 8, Route 11	Centennial Bridge Phase 6
Route 104	Clarks Mills Pond
Route 10	Coles Island Bridges
Route 130	Curry Brook No.1
Bridge Street	Edmundston Madawaska International Bridge - Mutli Year
Route 130	Florenceville Bridge Phase 4 - Multi Year
Route 130	Florenceville Trail Overhead
Route 1	Harbour Bridge Phase 3 - Multi Year
Route 1	Harbour Bridge - Phase 2
Hawkshaw Bridge Road	Hawkshaw Bridge Rehab - Multi - Year
Route 114	Kennebecasis River # 24
Tripp Settlement Road	Keswick River #3
Route 133	K480 - Kouchibouguac Bridge
Route 113	Lameque Shippagan - Phase 2
Route 113	Lameque Shippagan - Phase 3
Cross Road	Nackawic River # 3
Bridge Street	Nashwaak River #2
Route 8	Northwest Miramichi Bridge Phase 2 - Multi Year
Route 114	Petitcodiac Bridge
Route 114 Route 114	Petitcodiac Bridge Pollett River # 10
	Mactaquac Road Route 101 Route 114 Route 8, Route 11 Route 8, Route 11 Route 8, Route 11 Route 104 Route 10 Route 130 Bridge Street Route 130 Route 130 Route 1 Route 114 Tripp Settlement Road Route 113 Route 113 Route 113 Route 113 Cross Road Bridge Street

R180	Red Bridge Road	Renous River #2 (Closed)
R205	Route 11	Restigouche River #2 (Matapedia) - Multi Year
R215	Route 100	Reversing Falls Slope Stabilization
S081	Route 10	Salmon River #1 - Multi Year
S703	Route 102	Springhill Brook
Т390	Route 105	Tobique River Bridge #1 (Power Dam) Phase 3 - Multi Year

^{*}Projects in bold have a spend of \$5 million or greater

LARGE CULVERTS

ID	ROAD	DESCRIPTION
AC03	Route 112	Route 112 Culvert #3
CN11	Route 585	Route 585 Culvert #6
GA07	Route 160	Lord And Foy Brook Culvert #2
GU05	Route 313	Route 313 Culvert #1
J135	Kintore Road	Kintore Road Culvert
KR04	Route 11	Beatties Creek Culvert
KR28	Route 11	Route 11 Culvert #41
KW01	Saint Joseph Road	KW01 - Saint Joseph Road Culvert
MY07	Titus Road	Unnamed Titus Road Culvert (Chemin Titus)
N/A	Nail Factory Road	Nail Factory Road Culvert
N/A	Route 190	Route 190 Culvert
NB11	Route 118	Curtis Brook Culvert #1
NG01	Route 11	Gallows Brook Culvert #1
NG03	Route 11	Route 11 Culvert #22
NL01	Route 8	Stewarts Brook Culvert #1
NQ02	Route 425	Mckay Brook Culvert #1
P915	Puddington Road	Puddington Road Culvert
QJ16	South Caanan Road	Wilson Brook Culvert #4
S875	Route 102	Route 102 (Sucker Brook) Culvert
T730	Route 102	Route 102 (Tyng Brook) Culvert
TBD	Route 108	Route 108 Culvert
TC07	Route 102	Route 102 Culvert #27
VL02	Route 385	Route 385 Culvert No. 3 (VL02), Nictau
WD21	Route 106	Breau Creek Culvert #1
WM32	Route 106	McNaughton Brook Culvert #1
Y100	Route 490	Route 490 (Yankee Brook) Culvert

FERRY PROJECTS

ID	ROAD	DESCRIPTION
B099	Ferry Road	F08 Summerville Wharf Renewal
B11F10	N/A	F10 Harding's Point Landing - Landing Renewal
B11F16	N/A	F16 Earl's Wharf Landing - Landing Renewal
B11F17	N/A	F17 Evandale Landing - Landing Renewal
B11F18	N/A	F18 Kars Landing - Landing Renewal
B11F62	N/A	F62 Belleisle Belle Ferry Dry Dock Inspection & Refit
B11F81	N/A	F81 Evandale Haulout Airbags
B11F85	N/A	F85 Gagetown Ferry Dry Dock Inspection & Refit
K210	Kennebecasis Drive	F07 Millidgeville Wharf Renewal
L245	Route 172	Letete Timber Replacement
N/A	N/A	Letete Dredging

Planned Capital Projects 2024 – 2025

PAVING ARTERIALS

ROUTE 1 — ROUTE 99

ROAD NAME	DESCRIPTION	LENGTH (KM)
Route 2	End of MRDC Highway to Mapleton Road Area (Eastbound) - Minor Rehab	3.8
Route 3	York/Charlotte County Line to Lawrence Station Overpass (L185) - Minor Rehab	10.5
Route 4	Carvell Road to U.S. Border - Minor Rehab	3.4
Route 7	2020 Contract toward Welsford - Major Rehab	2.6
Route 7	Begin Four Lane to End of Four Lane (Southbound) - Minor Rehab	4.7
Route 7	2020 Contract toward Welsford - Minor Rehab	0.4
Route 7	End of MRDC Highway toward Brizley Brook (B726) - Minor Rehab	9.0
Route 8	Bass River (B165) Area to Route 11 Underpass (R620) - Minor Rehab	11.0
Route 8	Mill Street Area to McCarty Flats Brook No.1 (M170) Area - Minor Rehab	4.8
Route 8	Williamstown Road Area toward Route 420 - Reconstruction	6.0
Route 10	A Kierstead Road Area to McLean Mill Bridge (M256) - Reconstruction	1.3
Route 10	2023 Contract to Minto Village Limit - Reconstruction	3.3
Route 10	Balsam Avenue to Pine Street Area - Reconstruction	3.6
Route 11	Rue de la Gare Underpass (G600) toward Belledune Village Limit - Major Rehab	2.5
Route 11	Acadie Street to Nigadoo River (N310) Area - Minor Rehab	4.5
Route 11	Robinson Lake Road to Thompson Road Area - Minor Rehab	8.7
Route 11	2023 Contract to McKenzie Road Area - Major Rehab	2.8
Route 15	Aboujagane River (A030) to Kouchibouguac River (K485) - Minor Rehab	4.2
Route 16	Old Route 16 Road to Main Street Area - Major Rehab	3.9
Route 16	Upper Cape Road to Immigrant Road - Major Rehab	6.4
Route 16	Immigrant Road Area to Confederation Bridge Area - Minor Rehab	7.1
Route 16	Parson Road Area to Jolicure Road - Reconstruction	2.4

Route 17	Adams Gulch Area to CC Siding Bridge (C004) - Minor Rehab	11.6
Route 17	Big Fork Road Area toward Route 255 - Major Rehab	5.8
Route 17	2024 Paving Contract toward Route 255 - Minor Rehab	3.3

PAVING COLLECTORS

ROUTE 100 - ROUTE 199

ROAD NAME	DESCRIPTION	LENGTH (KM)
Route 101	Boyne Road to Elm View Lane - Reconstruction	5.8
Route 102	Queenstown Wharf Road Area toward Hampstead Ferry Road - Conversion Pulverize/Chip	7.4
Route 108	Sisson Ridge Cross Road Area toward Sisson Ridge Road - Reconstruction	2.6
Route 107	Beaufort Road Area to South Branch Southwest Miramichi River - Reconstruction	3.3
Route 109	Old River Road Area to Trout Brook (T525) Area Reconstruction	2.4
Route 109	Tobique River #3 (T395) to Route 380 - Minor Rehab	8.2
Route 111	Baines Brook Bridge (B045) to McGrath Road Area - Reconstruction	3.5
Route 111	Brook Street to Route 1 Overpass (C696) - Reconstruction	1.2
Route 113	Route 11 to Pallot Road - Minor Rehab	4.4
Route 117	Escuminac Point Road to Sargent Road - Reconstruction	3.3
Route 121	Monahan Drive Area to Sussex Town Limit - Major Rehab	3.5
Route 126	Rogersville Village Limit toward Route 480 - Reconstruction	2.7
Route 134	Route 280 to Campbellton City Limit - Minor Rehab	4.9
Route 134	Methot Road Area to Blair Malcolm Road - Minor Rehab	3.5
Route 134	Despres Road Area to Little Buctouche River Area - Reconstruction	6.1
Route 144	Saint-Léonard Town Limit to LaPlante Road - Major Rehab	3.3
Route 148	McKinnon Road to Route 628 - Reconstruction	3.0
Route 180	Johnson Brook (GB25) Area toward Caribou Mines Road - Major Rehab	1.8
Route 180	Johnson Brook (GB25) Area toward Caribou Mines Road - Minor Rehab	9.6

PAVING LOCALS

ROUTE 200 - ROUTE 999 AND NAMED ROADS

ROAD NAME	DESCRIPTION	LENGTH (KM)
Route 350	Sewel Lane Area to Route 11 - Reconstruction	3.0
Route 430	Route 360 to Rail Road Crossing Area - Conversion Pulverize/Chip	5.8
Route 505	Sainte-Anne Back Road Area to Côte-Sainte-Anne Road - Conversion Pulverize/ Chip	2.0
Route 505	Cap-Lumiere Road Area to Bedec Road Intersection - Conversion Pulverize/Chip	4.8
Route 515	Route 495 to de la Pointe Road - Reconstruction	4.3
Route 535	Route 134 to Ward Road - Minor Rehab	9.8
Route 620	Curriburg Road to Stanley Village Limit - Minor Rehab	5.2
Route 640	Hanwell Road - Route 2 Overpass (H280) to Cameron Road Area - Minor Rehab	8.9
Route 778	Mountain Road to Route 176 - Major Rehab	5.1
Route 790	Campbell Road Area to Wetmore Creek Road - Minor Rehab	5.8
Route 790	Campbell Road Area to Wetmore Creek Road - Reconstruction	6.2
Route 905	Clarence Road Area to Miller Brook Area (AE01) - Reconstruction	2.5
Route 933	Aboujagane River (A045) to des Babé Road - Conversion Pulverize/Chip	3.3
Route 950	Route 15 to Pit Road Area - Minor Rehab	4.4
Indian Mountain Road	Crossman Hills Road toward Route 490 - Major Rehab	1.0
Indian Mountain Road	Crossman Hills Road toward Route 490 - Minor Rehab	1.0
Mazerolle Settlement Road	Eastbound Ramps to Westbound Ramps - Minor Rehab	0.5
Juniper Road	Route 107 to Juniper Brook Road - Conversion Second Seal	1.6
Nevers Road	Route 2 to Route 655- Major Rehab	0.4
Nevers Road	Route 2 to Route 655- Reconstruction	2.0

CHIPSEAL

ROAD NAME	DESCRIPTION	LENGTH (KM)
Alannahs Way	Rolling Hill Drive to Mataya Drive - Levelling	0.2
Albert Melanson Road	South Shediac River Road to End of Designation - Reseal	1.4
Alison Street	Gallagher Road to Kelly Street - Reseal	0.1
Amelia Street	Smith Road to End of Chipseal - Levelling	0.1
Anagance Ridge Road	Route 1 to Knightville Road - Second Seal	6.4
Aspen Street	Woodland West Drive to Woodland East Drive - Reseal	0.4
Back Road	Plumweseep Road to Penobsquis Loop Road - Pulv/Double Seal	8.2
Back Bay Loop Road	Route 172 to Route 172 - Pulv/ Double Seal	2.1
Back Tracy Road	Tracy Village Limit to End of Designation - Second Seal	2.4
Base Road	Route 111 to End of Designation - Levelling	1.2
Beardsley Road	Poplar Street to Bedell Settlement Road - Reseal	3.3
Beaulieu Mill Road	Waddell Loop Road to Theriault Street - Reseal	0.8
Beaver Brook Road	2018 Reseal to End of Chipseal - Reseal	7.6
Beckies Way	Rolling Hill Drive to Country Wood Lane - Levelling	0.6
Beech Glen Road	Perth Andover Village Limit to Kintore Road - Reseal	7.1
Bocage Street	South Shediac River to End of Designation - Reseal	0.5
Bradley Court	Parlee Drive to End of Cul-de-sac - Reseal	0.1
Branch Road	End of Asphalt toward Broad Road - Reseal	8.5
Briar Rose Drive	Route 490 to Ammon Road - Reseal	0.5
Brook Street	Country View Drive to Kelly Street - Reseal	0.1
Brydges Street	Pointe-du-Chene Road to End of Designation - Second Seal	0.6
Burnt Church Road	2012 Contract to Church River Road - Pulv/Double Seal	3.3
Burton Evergreen Drive	Lindsay Lane to End of Designation - Pulv/Double Seal	1.4
Cassandra Lane	Fernwood Drive to Rockwood Way - Levelling	0.3
Champlain Boulevard	North Tetagouche Road to Milton Brae Street - Reseal	0.5

Chapel Point Road	Route 510 to End of Designation - Reseal	1.4
Chestnut Drive	Spruce Road to Base Road - Levelling	0.7
Church Street	Pointe-du-Chene Road to End of Chipseal - Second Seal	0.3
Cormier Road	Route 15 to LeBlanc Road - Reseal	1.8
Country View Drive	Hall Road to Jennie Road - Reseal	0.8
Country Wood Lane	Beckies Way to Shallon Lane - Levelling	0.5
Dale Avenue	Sheryl Drive to Suzan Drive - Reseal	0.5
Darlings Island Road	2020 Work to End of Designation - Levelling	5.2
Darryl Drive	Route 102 to Christopher Drive - Pulv/Double Seal	1.2
De la Pointe Road	Route 505 to Peter's Mill Bye Road - Conversion	0.6
de l'Église Avenue	Haut-Saint-Antoine to Saint-Antoine Village Limits - Reseal	0.7
Declaration Drive	Independence Street to End of Designation - Reseal	0.4
Devost Road	Route 144 to End of Chipseal - Levelling	0.4
Dillman Road	Route 770 to Junction of Canal/Maxwell Road - Reseal	0.9
Doucet Road	Route 144 to Soucy Road - Levelling	3.1
Drurys Cove Road	Riverview Drive East to Route 865 - Reseal	13.9
Ed Levesque Road	Start of Chipseal to Waddell Road - Reseal	0.2
Ellen Lane	Hazen Drive to Stirling Drive - Reseal	0.3
Enterprise Road	2022 Contract toward End of Designation - Second Seal	3.5
Fernwood Drive	Route 10 to Shallon Lane - Pulv/Double Seal	1.5
Four Roads Road	Pallot Road to Tracadie Municipal Limits - Second Seal	4.1
Frederick Lane	Ludford Lane to Slipp Drive - Levelling	0.2
Freedom Street	Liberty Lane to End of Designation - Reseal	0.6
French River Drive	Savoy Road to End of Designation - Reseal	0.2
Gagnon Road	Waddell Road to End of Designation - Reseal	0.2
Gallagher Road	Katherine Drive to Hillcrest Drive - Reseal	0.4
Gallaway Drive	Gallagher Road to Spruce Road - Reseal	0.1
	l .	1

Gerard Road	Saint-Antoine Village Limit to End of Chipseal - Reseal	1.6
Girvan Road	Route 510 to End of Designation - Reseal	0.1
Goose Lake Road	Route 940 to End of Chipseal - Reseal	2.1
Green's Point Road	Route 172 to end of Designation - Pulv/Double Seal	1.5
Hardwicke Road	Route 117 (East End) toward Hardwicke Wharf - Pulv/Double Seal	3.2
Harry Lane	Slipp Drive to Madonna Drive - Levelling	0.2
Harvey Cross Road	Route 915 to Marys Point Road - Reseal	0.3
Hazen Drive	Clara Drive to Leeland Way - Reseal	0.8
Hemlock Street	Woddland West Drive to Woodland East Drive - Reseal	0.4
Hillcrest Drive	Gallagher Road to Spruce Road - Reseal	0.1
Holbrook Lane	Ludford Lane to Slipp Drive - Levelling	0.2
Independence Street	Route 148 to Freedom Street - Reseal	0.4
Jason Avenue	North Tetagouche Road to Milton Brae Street - Reseal	0.7
Jennie Road	Kelly Street to Country View Drive - Reseal	0.1
Juniper Road	Route 107 to Juniper Brook Road - Second Seal	0.6
Joe King Bye Road	Joe King Drive to Ludford Lane - Levelling	0.1
Joe King Drive	Mazerolle Settlement Road to Lucy Lane - Levelling	1.0
Jordan Drive	Mikayla Street to Amelia - Levelling	0.4
Katherine Drive	Country View Drive to Gallagher Road - Reseal	0.3
Kelly Street	Hall Road to Jennie Road - Reseal	0.9
Kelly Street	Joe King Drive to Ludford Lane - Levelling	0.1
Kimberlee Lane	Darryl Drive to Hamilton Road - Pulv/Double Seal	0.3
Kintore Road	Kintore Tower Road Area to Intersection of Kincardine Road and Muniac Road - Reseal	10.0
Kintore Road	Route 109 to Kintore Tower Road Area - Levelling	10.8
Lakeside Drive	Stirling Drive to End of Designation - Reseal	0.4
Leeland Way	End of Cul-de-sac to Hannah Cresent Area - Reseal	0.8
Lemenager Road	South Shediac River toward Bateman Mill Road - Reseal	0.5

Liberty Lane	Route 148 to Freedom Street - Reseal	0.4
Line Road	Route 115 to End of Designation - Reseal	0.5
Line Road	Route 550 to Canada-USA Border - Reseal	1.9
Lower Durham Road	Route 628 to End of Designation - Levelling	7.5
Lucas Street	Route 490 to End of Designation - Reseal	0.4
Lucy Lane	Joe King Drive to Ludford Lane - Levelling	0.2
Ludford Bye Road	Ludford Lane to Slipp Lane - Levelling	0.2
Ludford Lane	Mazerolle Settlement Road to Holbrook Lane - Levelling	1.2
Madonna Drive	Harry Lane to End of Designation - Levelling	1.3
Mannhurst Cross Road	Route 885 to Baseline Road - Pulv/Double Seal	3.8
Mannhurst Road	Mannhurst Cross Road to Kings-Westmorland County Line - Pulv/Double Seal	1.5
Manor Road	Kelly Road to St. George Town Limits - Second Seal	0.8
Manor Road	Old St. Andrews Road to Kelly Road - Reseal	0.3
Marian Way	Fernwood Drive to Country Wood Lane - Levelling	1.0
Marys Point Road	Route 915 toward Route 915 (In Loop - North to South) - Reseal	4.1
Mataya Drive	Beckies Way to End of Designation - Levelling	1.9
Mathilda Street	Middle River Road to End of Designation - Levelling	0.4
McMinn Road	Route 760 to Rollingdam Road - Reseal	3.6
Meadow Way	Valley Park Lane to Morin Avenue - Levelling	0.2
Melissa Street	Route 10 to End of Designation - Levelling	1.0
Meredith Street	Stirling Drive to Jenkins Drive - Reseal	0.2
Middle River Road	Bathurst City Limit to Junction of Rio Grande Road/Theriault Road - Levelling	7.0
Mikayla Street	Smith Road to Jordan Drive - Levelling	0.2
Millstone Court	Route 490 to End of Designation - Reseal	0.3
Milton Brae Street	Rideau Drive to Jason Avenue - Reseal	0.5
Morin Avenue	Route 750 to Meadow Way - Levelling	0.2
Morris Road	Beaver Brook Road to End of Chipseal - Reseal	2.0
		1

Muniac Road	Route 105 to Junction of Kincardine/Kintore Road - Reseal	2.5
Nashwaak West Road	Route 107 to End of Designation - Reseal	2.0
Nauwigewauk Loop Road	Route 100 in Loop to Route 100 (North to South) - Second Seal	1.0
North Black River Road	Route 117 to End of Designation - Second Seal	6.2
North Tetagouche Road	Woodland Drive to End of Designation - Reseal	4.6
Northwest Cocagne Road	Saint-Damien Road to End of Chipseal - Reseal	0.5
Notre-Dame-de-Lourdes Road	Siegas No. 1 Road to Soucy Road - Pulv/Double Seal	10.4
O'Donnell Road	Route 11 to End of Designation - Reseal	0.4
Old Camp Road	Route 655 to End of Designation - Reseal	0.4
Old St. Andrews Road	Route 770 to Manor Road - Second Seal	0.8
Parker Road	Route 108 to Route 8 - Reseal	2.7
Parlee Drive	Hazen Drive to Bradley Court - Reseal	0.2
Peter Drive	Woodland Drive East to Haggerty Street - Reseal	0.5
Poirier Office Road	Route 115 toward Westmorland-Kent County Line - Reseal	1.7
Portage Vale Road	Portage Pit Road toward Route 895 - Reseal	5.3
Railway Avenue	Pointe-du-Chene Road to End of Designation - Second Seal	0.4
Raspberry Lane	Fernwood Drive to Rockwood Way - Levelling	0.2
Rideau Drive	Champlain Boulevard to Milton Brae Street - Reseal	0.4
Rockwood Way	Route 10 to End of Designation - Pulv/Double Seal	1.8
Roclin Street	Jason Avenue to Champlain Boulevard - Reseal	0.2
Rolling Hill Drive	Route 10 to Beckies Way - Pulv/Double Seal	2.3
Rosedale Road	Route 590 to Bennetts Lake - Pulv/Double Seal	5.5
Route 104	Route 570 to Howard Brook Road Area - Pulv/Double Seal	6.4
Route 104	Howard Brook Road Area to Day Brook #1 (D115) Area - Second Seal	6.6
Route 108	Victoria/York County Line to North Dungarvon River (N395) - Reseal	13.2
Route 116	Start at end of 2019 Work to County Line - Reseal	5.8
Route 122	Route 540 to Canda-USA Border - Reseal	11.0
	l .	I.

Route 305	Rail Street Area to Federal Wharf - Reseal	2.1
Route 415	Route 108 to Route 8 - Reseal	2.5
Route 505	Gaspereau River #1 (G135) to Beattie Creek #1 (B252) - Levelling	5.4
Route 510	Route 470 toward Targetville - Reseal	9.0
Route 550	Brookville Road to Good Corner Road Area - Reseal	7.2
Route 570	Black Brook Road to Pelkey Farm Road Area - Second Seal	2.9
Route 595	Grant Brook (G485) to Stairs Hill Road - Pulv/Double Seal	4.7
Route 595	2022 Contract to Grant Brook (G485) - Second Seal	2.8
Route 595	Stairs Hill Road to Bull Lake Area - Pulv/Double Seal	6.9
Route 610	Route 105 to Intersection of Route 615 - Reseal	1.1
Route 610	Route 105 to Intersection of Route 615 - Second Seal	6.7
Route 635	Lake Road to Depot Road - Reseal	4.2
Route 636	Route 635 to Hazen Lane - Second Seal	4.8
Route 640	Yoho Lake Road to Route 3 - Reseal	11.9
Route 760	Route 127 to Boyd Road - Reseal	11.4
Route 820	Second Lake Road to Route 111 - Reseal	9.7
Route 845	Clifton Royal Ferry Landing Road Area to Williams Road - Reseal	4.6
Route 860	Passekeag Road Area towards Route 865 - Reseal	9.0
Route 870	Collina Road to Route 875 - Pulv/Double Seal	9.9
Route 890	Kings/Westmorland County Line to Petitcodiac Village Limit - Second Seal	4.7
Route 915	New Horton Creek No. 1 to Newfoundland Creek - Reseal	12.2
Route 915	Newfoundland Creek to Alma Village Limits - Levelling	6.3
Route 945	Cap-Pele Village Limit toward Cormier Village Road - Reseal	6.6
Sarah Lane	Slipp Drive to Madonna Drive - Levelling	0.2
Saulnier Road	Route 115 to End of Designation - Reseal	0.4
Scott Road	Route 106 to Wheaton Settlement Road - Pulv/Double Seal	5.4
Sears Road	Goose Lake Road to End of Designation - Reseal	0.6
	ı	·

Sipp Drive Mazerolle Settlement to Harry Lane - Levelling 1.6 Smith Road Route 640 to Mikayla Street - Levelling 2.6 Smith Road Route 148 to Route 148 to Route 126 - Levelling 2.7 South Barnaby Road Route 118 to Route 126 - Levelling 2.7 South Shediac River Road Shediac River Road to Lamenager Road - Reseal 2.7 South Shediac River Road 3.5 Sormany Road Lugar Road Area to Trois Cantons Road Area - Second Seal 4.0 Sormany Road Trois Canton Road Area to End of Designation - Pulv/Double Seal 4.0 Spruce Road Route 111 to Chestnut Drive - Levelling 4.0 Spruce Road Route 111 to Chestnut Drive - Levelling 4.0 Station Loop Road Darlings Island Road to Route 100 - Second Seal 4.0 Signar Camp Trail Road Birch Hill Crescent to End of Designation - Reseal 4.0 Signar Camp Trail Road Birch Hill Crescent to End of Designation - Reseal 4.0 Signar Camp Trail Road Birch Hill Crescent to End of Designation - Reseal 4.0 Signar Camp Trail Road Birch Hill Crescent to End of Designation - Reseal 4.0 Signar Camp Trail Road Birch Hill Crescent to End of Designation - Reseal 4.0 Signar Camp Trail Road 6.0 Birch Hill Crescent to Birch Hill Crescent - Reseal 4.0 Signar Camp Trail Road 8.0 Birch Hill Crescent to Birch Hill Crescent - Reseal 4.0 Signar Camp Trail Road 8.0 Bertrand Village Limits to Gauvin Ouest Road - Reseal 5.0 Telly Road Bellefond Road to Beaver Brook Road - Reseal 5.0 Ulysae Street 5.0 Shediac River Road to Aurele Poincer Road - Reseal 5.0 Ulysae Street 5.0 Shediac River Road to Aurele Poincer Road - Reseal 5.0 Valley Park Lane 8.0 Route 750 to Route 750 to Route 750 Levelling 5.2 Valley Ranch Road 8.0 Route 950 to Meadow Way - Levelling 6.2 Valley Ranch Road 8.0 Route 950 to Meadow Way - Levelling 6.2 Valley Ranch Road 6.0 Route 950 to Meadow Way - Levelling 6.2 Valley Ranch Road 6.0 Route 950 to Meadow Way - Levelling 6.4 Waddell Loop Road 6.1 Waddell Road 6.0 Route 11 to 2019 Pulverizing Contract - Reseal 6.4 Weddell Collette Road 7.0 Reseal 7.2 Wesley Wayy 6.0 Ferriwood Drive to Rockwood Way - Levelling 7.0 Reseal 7.2	Shallon Lane	Fernwood Drive to Country Wood Lane - Levelling	1.1
Snowball Drive Slipp Drive to Madonna Drive - Levelling 9.2 South Barnaby Road Route 118 to Route 126 - Levelling 9.2 South Shediac River Road Shediac River Road to Lemenager Road - Reseal 4.0 Sormany Road Lugar Road Area to Trois Cantons Road Area - Second Seal 4.0 Sormany Road Trois Canton Road Area to End of Designation - Pulvi/Double Seal 4.0 Spruce Road Route 111 to Chestnut Drive - Levelling 9.4 Station Loop Road Darlings Island Road to Route 100 - Second Seal 1.4 Sugar Camp Trail Road Birch Hill Crescent to End of Designation - Reseal 0.3 Suzan Drive Road Birch Hill Crescent to End of Designation - Reseal 0.6 Tara Lane Birch Hill Crescent to Birch Hill Crescent - Reseal 0.2 Tarrtown Road Cahill Road to End of Designation - Levelling 4.5 Tally Road Bellefond Road to Beaver Brook Road - Reseal 3.1 Taylor Lake Road Bertrand Village Limits to Gauvin Ouest Road - Reseal 3.1 Tower Hill Road Road Route 750 to Route 755 - Levelling 5.9 Tweedside Road Lane 8 Area to End of Chipseal - Pulvi Double Seal 0.4 Valley Park Lane Road Route 151 to Route 490 - Reseal 1.7 Vienneau Road Route 151 to Route 490 - Reseal 1.7 Vienneau Road Road Route 151 to Route 490 - Reseal 1.7 Waddell Road Reils Road Gelfeijse Road to Grand Falls Town Limits - Reseal 0.4 Waddell Road Route 111 to 2019 Pulverizing Contract - Reseal 4.1 Weldfield Collette Road Route 11 to 2019 Pulverizing Contract - Reseal 4.2	Slipp Drive	Mazerolle Settlement to Harry Lane - Levelling	1.5
South Barnaby Road Route 118 to Route 126 - Levelling 9.2 South Shediac River Road Shediac River Road to Lemenager Road - Reseal 4.0 Sormany Road Lugar Road Area to Trois Cantons Road Area - Second Seal 4.0 Sormany Road Trois Canton Road Area to End of Designation - Pulv/Double Seal 4.0 Spruce Road Route 111 to Chestnut Drive - Levelling 0.4 Station Loop Road Darlings Island Road to Route 100 - Second Seal 1.4 Sugar Camp Trail Road Birch Hill Crescent to End of Designation - Reseal 0.3 Suzan Drive Robin Hood Avenue to End of Designation - Reseal 0.6 Tara Lane Birch Hill Crescent to Birch Hill Crescent - Reseal 0.2 Tarrtown Road Cahill Road to End of Designation - Reseal 3.1 Taylor Lake Road Route 111 to End of Designation - Reseal 3.1 Taylor Lake Road Belefond Road to Beaver Brook Road - Reseal 3.0 Theriault Road Belefond Road to Beaver Brook Road - Reseal 3.0 Theriault Road Bertrand Village Limits to Gauvin Ouest Road - Reseal 3.1 Tower Hill Road Road Lane & Area to End of Chipseal - Pulv/Double Seal 5.0 Ulysse Street Shediac River Road to Aurele Poirier Road - Reseal 0.4 Valley Park Lane Route 750 to Meadow Way - Levelling 0.2 Valley Ranch Road Route 115 to Route 490 - Reseal 1.7 Vienneau Road Route 945 to End of Designation - Reseal 0.4 Waddell Road Waddell Road (South End) to End of Designation - Reseal 0.4 Waddell Road Medell Road (South End) to End of Designation - Reseal 0.4 Waddell Road Medell Road (South End) to End of Designation - Reseal 0.4 Waddell Road Medell Road (South End) to End of Designation - Reseal 0.4	Smith Road	Route 640 to Mikayla Street - Levelling	1.6
South Shediac River Road Shediac River Road to Lemenager Road - Reseal 4.0 Sormany Road Lugar Road Area to Trois Cantons Road Area - Second Seal 4.0 Sormany Road Trois Canton Road Area to End of Designation - Pulv/Double Seal 4.0 Spruce Road Route 111 to Chestnut Drive - Levelling 0.4 Station Loop Road Darlings Island Road to Route 100 - Second Seal 1.4 Sugar Camp Trail Road Birch Hill Crescent to End of Designation - Reseal 0.3 Suzan Drive Robin Hood Avenue to End of Designation - Reseal 0.6 Tara Lane Birch Hill Crescent to Birch Hill Crescent - Reseal 0.2 Tarrtown Road Cahill Road to End of Designation - Reseal 0.2 Tarylor Lake Road Route 111 to End of Designation - Reseal 3.1 Taylor Lake Road Route 111 to End of Designation - Levelling 4.5 Telly Road Bellefond Road to Beaver Brook Road - Reseal 3.0 Thériault Road Bertrand Village Limits to Gauvin Ouest Road - Reseal 3.1 Tower Hill Road Route 750 to Route 755 - Levelling 5.9 Tweedside Road Lane 8 Area to End of Chipseal - Pulv/Double Seal 0.4 Valley Park Lane Route 750 to Meadow Way - Levelling 0.2 Valley Ranch Road Route 15 to Route 490 - Reseal 1.7 Vienneau Road Route 945 to End of Designation - Reseal 0.4 Waddell Road de l'Eglise Road to Grand Falls Town Limits - Reseal 0.4 Waddell Road Route 110 to 2019 Pulverizing Contract - Reseal 4.1	Snowball Drive	Slipp Drive to Madonna Drive - Levelling	0.2
Sormany Road Lugar Road Area to Trois Cantons Road Area - Second Seal 4.0 Sormany Road Trois Canton Road Area to End of Designation - Pulw/Double Seal 4.0 Spruce Road Route 111 to Chestnut Drive - Levelling 0.4 Station Loop Road Darlings Island Road to Route 100 - Second Seal 1.4 Sugar Camp Trail Road Birch Hill Crescent to End of Designation - Reseal 0.3 Suzan Drive Robin Hood Avenue to End of Designation - Reseal 0.6 Tara Lane Birch Hill Crescent to Birch Hill Crescent - Reseal 0.2 Tarrtown Road Cahill Road to End of Designation - Reseal 3.1 Taylor Lake Road Route 111 to End of Designation - Levelling 4.5 Telly Road Bellefond Road to Beaver Brook Road - Reseal 3.0 Thériault Road Bertrand Village Limits to Gauvin Ouest Road - Reseal 3.1 Tower Hill Road Route 750 to Route 755 - Levelling 5.9 Tweedside Road Lane 8 Area to End of Chipseal - Pulw/Double Seal 5.0 Ulysse Street Shediac River Road to Aurele Poirier Road - Reseal 0.4 Valley Park Lane Route 750 to Meadow Way - Levelling 0.2 Valley Ranch Road Route 115 to Route 490 - Reseal 1.7 Vienneau Road Route 945 to End of Designation - Reseal 0.4 Waddell Road Waddell Road (South End) to End of Designation - Reseal 0.4 Waddell Road Road Celefte Road Road to Grand Falls Town Limits - Reseal 0.4 Waddell Road Route 11 to 2019 Pulverizing Contract - Reseal 0.4	South Barnaby Road	Route 118 to Route 126 - Levelling	9.2
Sormany Road Trois Canton Road Area to End of Designation - Pulv/Double Seal 4.0 Spruce Road Route 111 to Chestnut Drive - Levelling 0.4 Station Loop Road Darlings Island Road to Route 100 - Second Seal 1.4 Sugar Camp Trail Road Birch Hill Crescent to End of Designation - Reseal 0.3 Suzan Drive Robin Hood Avenue to End of Designation - Reseal 0.6 Tara Lane Birch Hill Crescent to Birch Hill Crescent - Reseal 0.2 Tarrtown Road Cahill Road to End of Designation - Reseal 3.1 Taylor Lake Road Route 111 to End of Designation - Levelling 4.5 Telly Road Bellefond Road to Beaver Brook Road - Reseal 3.0 Thériault Road Bertrand Village Limits to Gauvin Ouest Road - Reseal 3.1 Tower Hill Road Route 750 to Route 755 - Levelling 5.9 Tweedside Road Lane 8 Area to End of Chipseal - Pulv/Double Seal 5.0 Ulysse Street Shediac River Road to Aurele Poirier Road - Reseal 5.0 Valley Park Lane Route 750 to Meadow Way - Levelling 0.2 Valley Ranch Road Route 945 to End of Designation - Reseal 1.7 Vienneau Road Route 945 to End of Designation - Reseal 1.4 Waddell Loop Road Waddell Road (South End) to End of Designation - Reseal 0.4 Waddell Road de l'Eglise Road to Grand Falls Town Limits - Reseal 4.1 Weldfield Collette Road Route 11 to 2019 Pulverizing Contract - Reseal 4.2	South Shediac River Road	Shediac River Road to Lemenager Road - Reseal	4.0
Spruce Road Route 111 to Chestnut Drive - Levelling 0.4 Station Loop Road Darlings Island Road to Route 100 - Second Seal 1.4 Sugar Camp Trail Road Birch Hill Crescent to End of Designation - Reseal 0.3 Suzan Drive Robin Hood Avenue to End of Designation - Reseal 0.6 Tara Lane Birch Hill Crescent to Birch Hill Crescent - Reseal 0.2 Tarrtown Road Cahill Road to End of Designation - Reseal 0.2 Tarrtown Road Route 111 to End of Designation - Levelling 4.5 Telly Road Bellefond Road to Beaver Brook Road - Reseal 3.0 Thériault Road Bertrand Village Limits to Gauvin Ouest Road - Reseal 3.1 Tower Hill Road Route 750 to Route 755 - Levelling 5.9 Tweedside Road Lane 8 Area to End of Chipseal - Pulv/Double Seal 5.0 Ulysse Street Shediac River Road to Aurele Poirier Road - Reseal 0.4 Valley Park Lane Route 750 to Meadow Way - Levelling 0.2 Valley Ranch Road Route 945 to End of Designation - Reseal 1.7 Weddell Loop Road Waddell Road (South End) to End of Designation - Reseal 0.4 Waddell Road Route 11 to 2019 Pulverizing Contract - Reseal 4.1 Weldfield Collette Road Route 11 to 2019 Pulverizing Contract - Reseal 4.2	Sormany Road	Lugar Road Area to Trois Cantons Road Area - Second Seal	4.0
Station Loop Road Darlings Island Road to Route 100 - Second Seal 1.4 Sugar Camp Trail Road Birch Hill Crescent to End of Designation - Reseal 0.3 Suzan Drive Robin Hood Avenue to End of Designation - Reseal 0.6 Tara Lane Birch Hill Crescent to Birch Hill Crescent - Reseal 0.2 Tarrtown Road Cahill Road to End of Designation - Reseal 3.1 Taylor Lake Road Route 111 to End of Designation - Levelling 4.5 Telly Road Bellefond Road to Beaver Brook Road - Reseal 3.0 Thériault Road Bertrand Village Limits to Gauvin Ouest Road - Reseal 3.1 Tower Hill Road Route 750 to Route 755 - Levelling 5.9 Tweedside Road Lane 8 Area to End of Chipseal - Pulv/Double Seal 5.0 Ulysse Street Shediac River Road to Aurele Poirier Road - Reseal 0.4 Valley Park Lane Route 750 to Meadow Way - Levelling 0.2 Valley Ranch Road Route 115 to Route 490 - Reseal 1.7 Vienneau Road Route 945 to End of Designation - Reseal 1.4 Waddell Loop Road Waddell Road (South End) to End of Designation - Reseal 0.4 Waddell Road de l'Eglise Road to Grand Falls Town Limits - Reseal 4.1 Weldfield Collette Road Route 11 to 2019 Pulverizing Contract - Reseal 4.2	Sormany Road	Trois Canton Road Area to End of Designation - Pulv/Double Seal	4.0
Sugar Camp Trail Road Birch Hill Crescent to End of Designation - Reseal 0.3 Suzan Drive Robin Hood Avenue to End of Designation - Reseal 0.6 Tara Lane Birch Hill Crescent to Birch Hill Crescent - Reseal 0.2 Tarrtown Road Cahill Road to End of Designation - Reseal 3.1 Taylor Lake Road Route 111 to End of Designation - Levelling 4.5 Telly Road Bellefond Road to Beaver Brook Road - Reseal 3.0 Thériault Road Bertrand Village Limits to Gauvin Ouest Road - Reseal 3.1 Tower Hill Road Route 750 to Route 755 - Levelling 5.9 Tweedside Road Lane 8 Area to End of Chipseal - Pulv/Double Seal 5.0 Ulysse Street Shediac River Road to Aurele Poirier Road - Reseal 0.4 Valley Park Lane Route 750 to Meadow Way - Levelling 0.2 Valley Ranch Road Route 115 to Route 490 - Reseal 1.7 Vienneau Road Route 945 to End of Designation - Reseal 0.4 Waddell Loop Road Waddell Road (South End) to End of Designation - Reseal 4.1 Weldfield Collette Road Route 11 to 2019 Pulverizing Contract - Reseal 4.2	Spruce Road	Route 111 to Chestnut Drive - Levelling	0.4
Suzan Drive Robin Hood Avenue to End of Designation - Reseal 0.6 Tara Lane Birch Hill Crescent to Birch Hill Crescent - Reseal 0.2 Tarrtown Road Cahill Road to End of Designation - Reseal 3.1 Taylor Lake Road Route 111 to End of Designation - Levelling 4.5 Telly Road Bellefond Road to Beaver Brook Road - Reseal 3.0 Thériault Road Bertrand Village Limits to Gauvin Ouest Road - Reseal 3.1 Tower Hill Road Route 750 to Route 755 - Levelling 5.9 Tweedside Road Lane 8 Area to End of Chipseal - Pulv/Double Seal 5.0 Ulysse Street Shediac River Road to Aurele Poirier Road - Reseal 0.4 Valley Park Lane Route 750 to Meadow Way - Levelling 0.2 Valley Ranch Road Route 115 to Route 490 - Reseal 1.7 Vienneau Road Route 945 to End of Designation - Reseal 1.4 Waddell Loop Road Waddell Road (South End) to End of Designation - Reseal 0.4 Waddell Road de l'Eglise Road to Grand Falls Town Limits - Reseal 4.1 Weldfield Collette Road Route 11 to 2019 Pulverizing Contract - Reseal 4.2	Station Loop Road	Darlings Island Road to Route 100 - Second Seal	1.4
Tara Lane Birch Hill Crescent to Birch Hill Crescent - Reseal 0.2 Tarrtown Road Cahill Road to End of Designation - Reseal 3.1 Taylor Lake Road Route 111 to End of Designation - Levelling 4.5 Telly Road Bellefond Road to Beaver Brook Road - Reseal 3.0 Thériault Road Bertrand Village Limits to Gauvin Ouest Road - Reseal 3.1 Tower Hill Road Route 750 to Route 755 - Levelling 5.9 Tweedside Road Lane 8 Area to End of Chipseal - Pulv/Double Seal 5.0 Ulysse Street Shediac River Road to Aurele Poirier Road - Reseal 0.4 Valley Park Lane Route 750 to Meadow Way - Levelling 0.2 Valley Ranch Road Route 115 to Route 490 - Reseal 1.7 Vienneau Road Route 945 to End of Designation - Reseal 1.4 Waddell Loop Road Waddell Road (South End) to End of Designation - Reseal 0.4 Waddell Road Road Route 11 to 2019 Pulverizing Contract - Reseal 4.2	Sugar Camp Trail Road	Birch Hill Crescent to End of Designation - Reseal	0.3
Tarrtown Road Cahill Road to End of Designation - Reseal 3.1 Taylor Lake Road Route 111 to End of Designation - Levelling 4.5 Telly Road Bellefond Road to Beaver Brook Road - Reseal 3.0 Thériault Road Bertrand Village Limits to Gauvin Ouest Road - Reseal 3.1 Tower Hill Road Route 750 to Route 755 - Levelling 5.9 Tweedside Road Lane 8 Area to End of Chipseal - Pulv/Double Seal 5.0 Ulysse Street Shediac River Road to Aurele Poirier Road - Reseal 0.4 Valley Park Lane Route 750 to Meadow Way - Levelling 0.2 Valley Ranch Road Route 115 to Route 490 - Reseal 1.7 Vienneau Road Route 945 to End of Designation - Reseal 1.4 Waddell Loop Road Waddell Road (South End) to End of Designation - Reseal 0.4 Waddell Road Route 11 to 2019 Pulverizing Contract - Reseal 4.1 Weldfield Collette Road Route 11 to 2019 Pulverizing Contract - Reseal 4.2	Suzan Drive	Robin Hood Avenue to End of Designation - Reseal	0.6
Taylor Lake Road Route 111 to End of Designation - Levelling 4.5 Telly Road Bellefond Road to Beaver Brook Road - Reseal 3.0 Thériault Road Bertrand Village Limits to Gauvin Ouest Road - Reseal 3.1 Tower Hill Road Route 750 to Route 755 - Levelling 5.9 Tweedside Road Lane 8 Area to End of Chipseal - Pulv/Double Seal 5.0 Ulysse Street Shediac River Road to Aurele Poirier Road - Reseal 0.4 Valley Park Lane Route 750 to Meadow Way - Levelling 0.2 Valley Ranch Road Route 115 to Route 490 - Reseal 1.7 Vienneau Road Route 945 to End of Designation - Reseal 1.4 Waddell Loop Road Waddell Road (South End) to End of Designation - Reseal 0.4 Waddell Road Route 11 to 2019 Pulverizing Contract - Reseal 4.2	Tara Lane	Birch Hill Crescent to Birch Hill Crescent - Reseal	0.2
Telly Road Bellefond Road to Beaver Brook Road - Reseal 3.0 Thériault Road Bertrand Village Limits to Gauvin Ouest Road - Reseal 3.1 Tower Hill Road Route 750 to Route 755 - Levelling 5.9 Tweedside Road Lane 8 Area to End of Chipseal - Pulw/Double Seal 5.0 Ulysse Street Shediac River Road to Aurele Poirier Road - Reseal 0.4 Valley Park Lane Route 750 to Meadow Way - Levelling 0.2 Valley Ranch Road Route 115 to Route 490 - Reseal 1.7 Vienneau Road Route 945 to End of Designation - Reseal 1.4 Waddell Loop Road Waddell Road (South End) to End of Designation - Reseal 0.4 Waddell Road Route 11 to 2019 Pulverizing Contract - Reseal 4.1 Weldfield Collette Road Route 11 to 2019 Pulverizing Contract - Reseal 4.2	Tarrtown Road	Cahill Road to End of Designation - Reseal	3.1
Thériault Road Bertrand Village Limits to Gauvin Ouest Road - Reseal 3.1 Tower Hill Road Route 750 to Route 755 - Levelling 5.9 Tweedside Road Lane 8 Area to End of Chipseal - Pulv/Double Seal 5.0 Ulysse Street Shediac River Road to Aurele Poirier Road - Reseal 0.4 Valley Park Lane Route 750 to Meadow Way - Levelling 0.2 Valley Ranch Road Route 115 to Route 490 - Reseal 1.7 Vienneau Road Route 945 to End of Designation - Reseal 1.4 Waddell Loop Road Waddell Road (South End) to End of Designation - Reseal 0.4 Waddell Road Route 11 to 2019 Pulverizing Contract - Reseal 4.1 Weldfield Collette Road Route 11 to 2019 Pulverizing Contract - Reseal 4.2	Taylor Lake Road	Route 111 to End of Designation - Levelling	4.5
Tower Hill Road Route 750 to Route 755 - Levelling 5.9 Tweedside Road Lane 8 Area to End of Chipseal - Pulv/Double Seal 5.0 Ulysse Street Shediac River Road to Aurele Poirier Road - Reseal 0.4 Valley Park Lane Route 750 to Meadow Way - Levelling 0.2 Valley Ranch Road Route 115 to Route 490 - Reseal 1.7 Vienneau Road Route 945 to End of Designation - Reseal 1.4 Waddell Loop Road Waddell Road (South End) to End of Designation - Reseal 0.4 Waddell Road Route 11 to 2019 Pulverizing Contract - Reseal 4.1 Weldfield Collette Road Route 11 to 2019 Pulverizing Contract - Reseal 4.2	Telly Road	Bellefond Road to Beaver Brook Road - Reseal	3.0
Tweedside Road Lane 8 Area to End of Chipseal - Pulv/Double Seal 5.0 Ulysse Street Shediac River Road to Aurele Poirier Road - Reseal 0.4 Valley Park Lane Route 750 to Meadow Way - Levelling 0.2 Valley Ranch Road Route 115 to Route 490 - Reseal 1.7 Vienneau Road Route 945 to End of Designation - Reseal 1.4 Waddell Loop Road Waddell Road (South End) to End of Designation - Reseal 0.4 Waddell Road Route 11 to 2019 Pulverizing Contract - Reseal 4.1 Weldfield Collette Road	Thériault Road	Bertrand Village Limits to Gauvin Ouest Road - Reseal	3.1
Ulysse Street Shediac River Road to Aurele Poirier Road - Reseal 0.4 Valley Park Lane Route 750 to Meadow Way - Levelling 0.2 Valley Ranch Road Route 115 to Route 490 - Reseal 1.7 Vienneau Road Route 945 to End of Designation - Reseal 1.4 Waddell Loop Road Waddell Road (South End) to End of Designation - Reseal 0.4 Waddell Road de l'Eglise Road to Grand Falls Town Limits - Reseal 4.1 Weldfield Collette Road Route 11 to 2019 Pulverizing Contract - Reseal 4.2	Tower Hill Road	Route 750 to Route 755 - Levelling	5.9
Valley Park LaneRoute 750 to Meadow Way - Levelling0.2Valley Ranch RoadRoute 115 to Route 490 - Reseal1.7Vienneau RoadRoute 945 to End of Designation - Reseal1.4Waddell Loop RoadWaddell Road (South End) to End of Designation - Reseal0.4Waddell Roadde l'Eglise Road to Grand Falls Town Limits - Reseal4.1Weldfield Collette RoadRoute 11 to 2019 Pulverizing Contract - Reseal4.2	Tweedside Road	Lane 8 Area to End of Chipseal - Pulv/Double Seal	5.0
Valley Ranch RoadRoute 115 to Route 490 - Reseal1.7Vienneau RoadRoute 945 to End of Designation - Reseal1.4Waddell Loop RoadWaddell Road (South End) to End of Designation - Reseal0.4Waddell Roadde l'Eglise Road to Grand Falls Town Limits - Reseal4.1Weldfield Collette RoadRoute 11 to 2019 Pulverizing Contract - Reseal4.2	Ulysse Street	Shediac River Road to Aurele Poirier Road - Reseal	0.4
Vienneau RoadRoute 945 to End of Designation - Reseal1.4Waddell Loop RoadWaddell Road (South End) to End of Designation - Reseal0.4Waddell Roadde l'Eglise Road to Grand Falls Town Limits - Reseal4.1Weldfield Collette RoadRoute 11 to 2019 Pulverizing Contract - Reseal4.2	Valley Park Lane	Route 750 to Meadow Way - Levelling	0.2
Waddell Loop Road Waddell Road (South End) to End of Designation - Reseal 0.4 Waddell Road de l'Eglise Road to Grand Falls Town Limits - Reseal 4.1 Weldfield Collette Road Route 11 to 2019 Pulverizing Contract - Reseal 4.2	Valley Ranch Road	Route 115 to Route 490 - Reseal	1.7
Waddell Road de l'Eglise Road to Grand Falls Town Limits - Reseal 4.1 Weldfield Collette Road Route 11 to 2019 Pulverizing Contract - Reseal 4.2	Vienneau Road	Route 945 to End of Designation - Reseal	1.4
Weldfield Collette Road Route 11 to 2019 Pulverizing Contract - Reseal 4.2	Waddell Loop Road	Waddell Road (South End) to End of Designation - Reseal	0.4
	Waddell Road	de l'Eglise Road to Grand Falls Town Limits - Reseal	4.1
Wesley Way Fernwood Drive to Rockwood Way - Levelling 0.4	Weldfield Collette Road	Route 11 to 2019 Pulverizing Contract - Reseal	4.2
	Wesley Way	Fernwood Drive to Rockwood Way - Levelling	0.4

Wheaton Settlement Road	Scott Road to McKinnon Road - Second Seal	3.8
Wheaton Settlement Road	McKinnon Road to Junction of Intervale/Fawcett Hill - Pulv/Double Seal	3.9
Wickett Lane	Slipp Drive to Madonna Drive - Levelling	0.2
Williamstown Road	Route 108 to Route 8 - Reseal	2.5
Woodland Drive	North Tetagouche Road to Junction of Woodland East/Woodland West - Reseal	0.2
Woodland East Drive	Woodland Drive to End of Designation - Reseal	0.6
Woodland West Drive	Woodland Drive to End of Designation - Reseal	0.5

GRADING

ROAD NAME	DESCRIPTION	LENGTH (KM)
Lovers Lane	Lovers Lane Embankment Repair	0.4
Route 105	Route 105 - Brayall Road Embankment Repair	0.5
Route 11	Restigouche Drive - Slope Repair - Addington	0.1
Route 11	Route 11 Ramp Acceleration Lane Lengthening (multi year)	1.4
Route 11	Passing Lanes	-
Route 114	Route 114 (Hillsborough Road) - Gray Brook Area - Grading & Paving	0.3
Route 114	Route 114 Hopewell Cape Area To Bennett Lake Area Slope Repair - Multi Year	2.9
West River Road	Slope Repair - Ortonville	0.1
West River Road	Slope Repair - Ortonville	0.1
Route 8	Bartibog Rr Bridge 2 (B144) and Tabusintac Rr Bridge 3 (T015) - Wildlife Crossing(s)	-
Route 172	Upper L'Etang Left Turn Lane	0.5

PROVINCIAL-MUNICIPAL HIGHWAY PARTNERSHIP

Formerly known as Municipal Designated Highway Program

ROAD NAME	DESCRIPTION	MUNICIPALITY	LENGTH (KM)
Belleisle Road	Belleisle Road, Route 124 to village limit, leveling	Norton	4.3
Bellevue Street	Rue Bellevue, Route 120 to village limit, pulverize/double seal	Lac Baker	0.9
Boudreau Road	Chemin des Boudreau, Route 11 to village limit, second seal	Bertrand	2.5
Cherry Hill Road	Cherry Hill Road, Route 715 to village limit, second seal	Cambridge-Narrows	2.9
Desjardins Road	Desjardins Road, Route 108 to village limit, paving	Drummond	1.4
Doctor's Hill Road	Doctor's Hill Road, Tilley Road to Route 102, drainage/paving	Gagetown	0.6
Everard H Daigle Boulevard	Everard H Daigle Boulevard, curb & gutter/paving	Grand Falls	1.4
Gorge Road	Gorge Road, King's Bridge Boulevard to Front Mountain Road, paving	Moncton	1.7
Marven Road	Marven Road, Route 124 to Belleisle Road, reseal	Norton	3.5
Pleasant Drive	Pleasant Drive, 2021 contract to towards village limit, paving	Chipman	1.2
Riverview Drive	Riverview Drive, Water Street to Salmon Boulevard, paving	Campbellton	0.2
Route 105	Riverside Drive, Scott Lane towards civic 127, upgrading	Fredericton	0.3
Route 106	Main Street, Granite Drive to River Road, paving	Salisbury	0.9
Route 109	Main Street, tourist park entrance to Route 108, paving	Plaster Rock	0.8
Route 11	Rue Principale, Intersection Route 450 (rue Robichaud) and Route 460 (rue Stymiest), curb & gutter	Neguac	-
Route 113	1ere Rue, rue Clermont-Mallet to civic 470, storm sewer	Shippagan	0.3
Route 114	Main Street, civic 2736 to Salem Road, paving	Hillsborough	0.2
Route 114	Hillsborough Road, Emery Street to Point Park Drive, curb & gutter/ paving	Riverview	0.4
Route 133	Rue Main, Scoudouc River Bridge to rue Chesley, storm sewer/curb & gutter/paving	Shediac	0.3
Route 134	Rue Principale, rue Champlain to rue Clairfontaine, shoulder paving	Petit-Rocher	0.3
Route 134	Rue Principale, ruisseau Guitard to civic 157, shoulder paving	Pointe-Verte	0.8
Route 134	Rue Principale, rue Landry to rue Jacques, storm sewer, paving	Beresford	1.0
Route 134	Victoria Street, Eddy Street to Town Limit, paving	Dalhousie	2.0

Route 134	Main Street, Church parking lot to Jacquet River Bridge, storm sewer/ curb & gutter/paving	Belledune	0.5
Route 134	Rue Evangeline, Community Centre (civic 70) to civic 125, ditching/ paving	Bouctouche	0.8
Route 134	Rue Principale, village limit to rue Soleil Couchant, storm sewer/curb & gutter/paving	Saint-Louis-de-Kent	1.3
Route 145	Boulevard St-Pierre Est, civic 60, storm sewer	Caraquet	-
Route 176	Main Street, Hydoline area towards ferry landing, paving	Blacks Harbour	1.0
Route 177	River Valley Drive, Milligan Brook to Ononette Road, curb & gutter	Grand-Bay Westfield	0.4
Route 193	Palmer Brook Road, Route 1 to Route 100, paving	Quispamsis	1.4
Route 560	Main Street, Route 110 to south village limit, paving	Centerville	1.2
Route 565	Mechanic Street, civic 63 to village limit, ditching/paving	Bath	1.4
Route 605	Maple Ridge Road, village limit to asphalt, pulverize/double seal	Millville	1.3
Route 855	Village limit to village limit, reseal	Norton	2.4
Route 890	Hillgrove Road, village limit to King Street, ditching/level & reseal	Petiticodiac	0.8
Route 915	Scenic Drive, ditching/shoulder reconstruction	Alma	0.3
Route 915	Scenic Drive, village limit to Bucket Hill, level & reseal	Alma	3.9
Route 925	Rue Saint-Thomas, rue Centrale to chemin Royal, paving	Memramcook	1.5
Route 970	Shemogue Road, Main Street to roundabout, paving	Port Elgin	0.6
Upper Hampstead Road	Upper Hampstead Road, drainage/replace culverts, level & reseal	Gagetown	3.6
Water Street West	Water Street West, Subway Street to Riverview Drive, paving	Campbellton	0.2
Wilsey Road	Village limt to Route 101, storm sewer/curb & gutter/paving/pulverize double seal	Fredericton Junction	2.6

BRIDGES

ID	ROAD	DESCRIPTION
C244	Route 8, Route 11	Centennial Bridge Sidewalk - Multi Year
C244	Route 8, Route 11	Centennial Bridge Phase 9 - Multi Year
C244	Route 8, Route 11	Centennial Bridge Sidewalk Approach Structures - Multi Year
F470	Route 130	Florenceville Bridge Phase 5 - Multi Year
G395	Route 130	Grand Falls - Multi Year
H290	Route 1	Harbour Bridge Phase 4 - Multi Year
L100	Route 113	Lameque Shippagan Phase 4
L385	Route 790	Little Dipper Harbour
M266	Scotch Settlement Road	McQuade Brook #1
N305	Route 134	Nigadoo River #1
N665	Route 8	Northwest Miramichi Bridge Phase 3 - Multi Year
N665	Route 8	Northwest Miramichi Bridge Detour Repairs (If Required)
N705	Route 101	Northwest Oromocto #1 - Multi Year
N845	Route 102	Otnabog River #1 - Multi Year
S219	S.C. East Breakwater Road	Seal Cove Draw
S727	Route 4	St. Croix Vanceboro Bridge - Multi Year

^{*}Projects in bold have a spend of \$5 million or greater

LARGE CULVERTS

ID	ROAD	DESCRIPTION
CP09	Route 105	Route 105 Culvert #27
DG12	Ingalls Head Road	Bonney Brook Culvert # 3
GP04	Route 355	Sewell Brook Culvert #2
KR25	Route 11	Route 11 Culvert #42
KW15	Route 126	Route 126 Culvert #3
KX31	Route 11	Route 11 Culvert #48
KX32	Route 11	Southbound On/Off Ramps Culvert at Bridge G550 Interchange
KX34	Route 11	Route 11 Culvert #38
NP02	Route 8	Mill Cove Brook Culvert #1
TB01	Route 785	Scribner Brook Culvert No. 1 (TB01), Route 785
TG07	Route 101	Gullison Brook Culvert #1
VH11	Route 130	Boutot Brook Culvert #2
WS24 -WS25	Route 2	Aulac Interchange

FERRY PROJECTS

ID	ROAD	DESCRIPTION
D230	Route 772	Deer Island Wharf Ramp Widening
B11F98	N/A	F98 R.G.L. Fairweather Dry Dock Inspection & Refit
B11F11	N/A	F11 Kennebecasis Island Landing - Landing Renewal
B11F12	N/A	F12 Summerville Rd Landing - Landing Renewal

Planned Capital Projects 2025 – 2026

PAVING ARTERIALS

ROUTE 1 — ROUTE 99

ROAD NAME	DESCRIPTION	LENGTH (KM)
Route 2	Aulac River (A750) Area to Tantramar River North (T045) Westbound Lanes - Minor Rehab	3.2
Route 3	Andersonville Road Area to Jackson Road - Major Rehab	4.0
Route 3	Andersonville Road Area to Jackson Road - Major Rehab	0.5
Route 7	Begin of Four Lane to End of Four Lane (Northbound) - Minor Rehab	4.8
Route 8	End of Concrete Highway to Northwest Miramichi River #1 (N665) - Major Rehab	1.2
Route 8	Route 107 to Arbour Lane Area - Major Rehab	5.0
Route 8	Route 107 to Arbour Lane Area - Minor Rehab	4.8
Route 10	Pine Street Area to Noonan Road Area - Reconstruction	3.5
Route 10	Route 10/105 Intersection to Partridge Valley Road Area - Reconstruction	5.7
Route 11	Thompson Road Overpass (T270) Area toward Tide Head Village Limit - Major Rehab	5.0
Route 11	Rue Principale Area to Highway Scale Area - Minor Rehab	7.0
Route 11	Thompson Road Overpass (T270) Area toward Tide Head Village Limit - Minor Rehab	2.9
Route 11	Miramichi City Limit to Bartibog River Bridge (B141) - Major Rehab	6.6
Route 11	South Napan Road Area to Miramichi City Limit - Minor Rehab	1.4
Route 11	Saint Charles River (A225) toward Route 480 - Major Rehab	6.0
Route 16	Route 970 Area to Jake Road Area - Minor Rehab	5.6
Route 17	St-Quentin Town Limit to Restigouche/Victoria County Line Area - Major Rehab	1.9

PAVING COLLECTORS

ROUTE 100 — ROUTE 199

ROAD NAME	DESCRIPTION	LENGTH (KM)
Route 102	Blair Lane Area to Devil's Back Creek (D340) - Reconstruction	3.1
Route 102	Hampstead Ferry Road Area to Queens/Kings County Line - Conversion Pulverize/ Chip	5.8
Route 102	Fredericton City Limit to Prospect Street - Major Rehab	5.2
Route 102	Queenstown Wharf Road Area toward Hampstead Ferry Road - Conversion Second Seal	7.4
Route 105	Fredericton City Limit to Princess Margaret Bridge - Major Rehab	2.6
Route 105	Queens/Sunbury County Line Area to Route 690 Area - Minor Rehab	6.0
Route 105	Perth-Andover Village Limit to Hanson Gulch (H255) - Reconstruction	1.8
Route 106	Lower Mountain Road to Moncton City Limit - Major Rehab	4.4
Route 107	South Branch Southwest Miramichi River #9 (S686) to East Knowlesville Road Area - Reconstruction	3.7
Route 109	Trout Brook (T525) Area to Tobique River Bridge (T395) - Minor Rehab	2.2
Route 111	McGarth Road to St. Martins Village Limit - Reconstruction	2.9
Route 113	2021 Contract to Lameque Town Limit - Major Rehab	4.2
Route 114	Brookton Road to Riverside-Albert Village Limit - Reconstruction	4.2
Route 115	Moncton City Limit to McQuade Brook (WM10) - Minor Rehab	6.1
Route 120	St-Hilaire Village Limit to Edmundston City Limit - Major Rehab	1.8
Route 126	Barnaby River Bridge Area (B111) toward Lakeland Road - Reconstruction	4.1
Route 126	Kouchibouguac River (K475) toward Kouchibouguacis River (K535) - Major Rehab	5.3
Route 127	2020 Contract to Champlain Drive - Asphalt Major	4.0
Route 144	2022 Contract to Sainte-Anne Village Limit - Minor Rehab	5.9
Route 148	Route 628 to Tay River Bridge (T095) Area - Reconstruction	1.8
Route 160	Onile Comeau Street toward Route 134 - Major Rehab	3.1
Route 180	Bathurst City Limit to Bathurst Airport Area - Reconstruction	3.3

PAVING LOCALS

ROUTE 200 — ROUTE 999 AND NAMED ROADS

ROAD NAME	DESCRIPTION	LENGTH (KM)
Route 305	Route 113 to Sainte-Marie-Saint-Raphaël Village Limit - Major Rehab	3.0
Route 420	Route 415 to Indian Gardens Road Area - Conversion Pulverize/Chip	1.7
Route 420	Johnsons Road Area to End of Pavement - Conversion Pulverize/Chip	4.9
Route 430	Route 360 to Rail Road Crossing Area - Conversion Second Seal	5.8
Route 490	Moncton City Limit to Ammon Road - Minor Rehab	1.2
Route 505	Sainte-Anne Back Road Area to Côte-Sainte-Anne Road - Conversion Second Seal	2.0
Route 505	Cap-Lumiere Road Area to Bedec Road Intersection - Conversion Second Seal	4.8
Route 530	Grand-Digue Road to Route 134 - Minor Rehab	4.1
Route 535	Ward Road to de Quai-Saint-Thomas Road - Minor Rehab	2.8
Route 790	Wetmore Creek Road to Route 1 - Minor Rehab	4.1
Route 885	Springhill Road to Route 112 - Conversion Pulverize/Chip	6.5
Route 905	Miller Brook Area (AE01) to Route 895 - Reconstruction	2.5
Route 933	Aboujagane River (A045) to des Babé Road - Conversion Second Seal	3.3
Route 950	Bellerive Road Area to Cap-Pelé Village Limit - Minor Rehab	4.2
Robertville Road	Route 315 to Sainte-Louise Road - Minor Rehab	2.7
Robertville Road	Route 315 to Sainte-Louise Road - Reconstruction	1.6
Saint-André Road	Route 255 to Grand Falls Town Limit - Minor Rehab	2.0

CHIPSEAL

DESCRIPTION	LENGTH (KM)
Rainbow Drive to Gerome Street - Reseal	0.4
Rolling Hill Drive to Mataya Drive - Reseal	0.2
Carlisle Road to End of Designation - Reseal	0.8
Smith Road to End of Chipseal - Reseal	0.1
Plumweseep Road to Penobsquis Loop Road - Second Seal	8.2
Route 172 to Route 172 - Second Seal	2.1
Route 111 to End of Designation - Reseal	1.2
Route 933 to End of Designation - Reseal	0.7
Meadow Drive to End of Designation - Reseal	0.4
Rolling Hill Drive to Country Wood Lane - Reseal	0.6
Gillis Crescent to End of Designation - Reseal	0.5
Cynthia Drive to End of Designation - Reseal	0.2
Cedar Avenue to Crandall Road - Reseal	0.3
Route 17 to Baseline Road - Levelling	0.9
Burnett Drive to Camber Drive - Reseal	0.2
Camber Drive to Beaver Lane - Reseal	1.3
Brittain Road to End of Designation - Reseal	0.2
Route 640 to Camber Drive - Reseal	1.5
2012 Contract to Church River Road - Second Seal	3.3
Lindsay Lane to End of Designation - Second Seal	1.4
Route 640 to Brookdale Drive - Reseal	2.5
End of Designation to End of Designation (Past Cartier Drive and Jacques Street (West to East)) - Reseal	0.7
Route 105 to Carlisle Road - Reseal	0.2
Carleton Drive to Jacques Drive - Reseal	0.4
Menzies Drive to Burnett Drive - Reseal	0.2
Fernwood Drive to Rockwood Way - Reseal	0.3
	Rainbow Drive to Gerome Street - Reseal Rolling Hill Drive to Mataya Drive - Reseal Carlisle Road to End of Designation - Reseal Smith Road to End of Chipseal - Reseal Plumweseep Road to Penobsquis Loop Road - Second Seal Route 172 to Route 172 - Second Seal Route 171 to End of Designation - Reseal Route 933 to End of Designation - Reseal Meadow Drive to End of Designation - Reseal Rolling Hill Drive to Country Wood Lane - Reseal Gillis Crescent to End of Designation - Reseal Cynthia Drive to End of Designation - Reseal Cynthia Drive to End of Designation - Reseal Cedar Avenue to Crandall Road - Reseal Route 17 to Baseline Road - Levelling Burnett Drive to Beaver Lane - Reseal Camber Drive to Beaver Lane - Reseal Brittain Road to End of Designation - Reseal Route 640 to Camber Drive - Reseal 2012 Contract to Church River Road - Second Seal Lindsay Lane to End of Designation - Second Seal Route 640 to Brookdale Drive - Reseal End of Designation to End of Designation (Past Cartier Drive and Jacques Street (West to East) - Reseal Route 105 to Carlisle Road - Reseal Carleton Drive to Jacques Drive - Reseal

Cedar Ridge Drive Robby Street to End of Designation - Reseal 0.5 Challeur Street Route 315 to Carleton Drive - Reseal 1.1 Challeur Street Route 315 to Carleton Drive - Reseal 0.1 Charters Settlement Road 2018 Contract to End of Designation - Pulv/Double Seal 1.1 Chestruit Drive Spruce Road to Base Road - Reseal 0.7 Clearwiser Street Beaumont Road to Clearview Crescent (Private) - Reseal 0.2 Clearwiser Drive Devices Drive to Ner-Rock Drive - Reseal 0.3 Cornellus Lane Decrivood Drive to Marlow Road - Reseal 0.3 Cook Avenue Charters Settlement Road to Reinbow Drive - Reseal 0.6 Country Wood Lane Beckies Way to Shallon Lane - Reseal 0.5 Cove Road Route 115 to Scotch Settlement Road - Reseal 0.8 Crandall Road Brittain Road to End of Chipseal - Reseal 0.2 Cynthia Drive Davies Drive to End of Designation - Reseal 0.2 Cynthia Drive Begin of Designation to End of Designation - Reseal 0.5 Cynthia Drive Begin of Designation to End of Designation - Reseal 0.2 Ophers Lan			
Chaleur Street Route 315 to Carleton Drive - Reseal 0.1 Charters Settlement Road 2018 Contract to End of Designation - Pulv/Double Seal 1.1 Chestnut Drive Spruce Road to Base Road - Reseal 0.7 Clearview Street Beaumont Road to Clearview Crescent (Private) - Reseal 0.2 Clearwater Drive Davies Drive to Ner-Rock Drive - Reseal 0.3 Cornelius Lane Deerwood Drive to Marlow Road - Reseal 0.3 Concellus Lane Deerwood Drive to Marlow Road - Reseal 0.3 Cook Avenue Charters Settlement Road to Rainbow Drive - Reseal 0.5 Country Wood Lane Beckies Way to Shallon Lane - Reseal 0.5 Cover Road Route 115 to Scotch Settlement Road - Reseal 0.5 Crandall Road Brittain Road to End of Designation - Reseal 0.8 Crandall Road Brittain Road to End of Chipseal - Reseal 0.2 Cynthia Drive Davies Drive to End of Designation - Reseal 0.2 Cynthia Drive Davies Drive to End of Designation - Reseal 0.2 Cynthia Drive Begin of Designation to End of Designation - Reseal 0.5 Cyphers Lane Camber Drive to Brookdale Drive - Reseal 0.5 Cyphers Lane Camber Drive to Brookdale Drive - Reseal 0.5 Davies Drive Route 102 to Christopher Drive - Second Seal 1.2 Davies Drive Britain Road to Cynthia Drive - Reseal 0.1 de la Grande-Rivière Road Diamond Road to Powerline Area - Pulv/Double Seal 1.2 Davies Drive Bourgeon Road to Saint-Andre Village Limit and Saint-Andre Village Limit to Madawaska/kictoria County, Line - Levelling 1.7 Devost Road Route 114 to Route 915 - Reseal 0.4 Didler Street Lee-Ann Avenue to Helene Avenue - Reseal 0.4 Didler Street Lee-Ann Avenue to Helene Avenue - Reseal 0.9 Fernwood Drive Route 105 Shallon Lane - Second Seal 1.5 Erramond Drive Route 105 Shallon Lane - Second Seal 1.5	Cedar Circle Road	Robby Street to End of Designation - Reseal	0.5
Charters Settlement Road 2018 Contract to End of Designation - Pulv/Double Seal 1.1 Chestnut Drive Spruce Road to Base Road - Reseal 0.2 Clearwiser Street Beaumont Road to Clearwiser Crescent (Private) - Reseal 0.3 Cornelius Lane Deerwood Drive to Ner-Rock Drive - Reseal 0.3 Cornelius Lane Deerwood Drive to Marlow Road - Reseal 0.6 Country Wood Lane Beckies Way to Shallon Lane - Reseal 0.5 Cove Road Route 115 to Scotch Settlement Road - Reseal 0.6 Country Wood Lane Beckies Way to Shallon Lane - Reseal 0.6 Country Wood Lane Beckies Way to Shallon Lane - Reseal 0.6 Country Wood Lane Beckies Way to Shallon Lane - Reseal 0.6 Cover Road Route 115 to Scotch Settlement Road - Reseal 0.8 Crandall Road Brittain Road to End of Designation - Reseal 0.8 Crandall Road Crandall Road to End of Chipseal - Reseal 0.2 Cynthia Drive Davies Drive to End of Designation - Reseal 0.2 Cynthia Drive Begin of Designation to End of Designation - Reseal 0.5 Cynthia Drive Begin of Designation to End of Designation - Reseal 0.2 Darlings Island Road 2020 Work to End of Designation - Reseal 0.2 Darlings Island Road 2020 Work to End of Designation - Reseal 0.1 Davies Drive Brittain Road to Cynthia Drive - Second Seal 1.2 Davies Drive Brittain Road to Cynthia Drive - Reseal 0.1 de In Grande-Rivière Road Baurgoin Road to Saint-Andre Village Limit to Madawaska-Victoria County Line - Levelling Beach Road Route 114 to Route 915 - Reseal 0.4 Dennis Beach Road Route 114 to Route 915 - Reseal 0.4 Didier Street Lee-Ann Avenue to Helene Avenue - Reseal 0.4 Didier Street Lee-Ann Avenue to Helene Avenue - Reseal 0.9 Derwood Road Route 10 to Shallon Lane - Second Seal 1.5 Errewood Drive Route 10 to Shallon Lane - Second Seal 1.5	Cedar Ridge Drive	Ambleside Drive to Kathleen Crescent - Reseal	1.1
Chestmut Drive Spruce Road to Base Road - Reseal 0.7 Clearview Street Beaumont Road to Clearview Crescent (Private) - Reseal 0.2 Clearwater Drive Davies Drive to Ner-Rock Drive - Reseal 0.3 Cornelius Lane Deerwood Drive to Marlow Road - Reseal 0.3 Cook Avenue Charters Settlement Road to Rainbow Drive - Reseal 0.6 Country Wood Lane Beckies Way to Shallon Lane - Reseal 0.5 Cove Road Route 115 to Scotch Settlement Road - Reseal 0.5 Cove Road Route 115 to Scotch Settlement Road - Reseal 0.8 Crandall Road Brittain Road to End of Designation - Reseal 0.8 Crandall West Road Crandall Road to End of Chipseal - Reseal 0.2 Cynthia Drive Davies Drive to End of Designation - Reseal 0.2 Cynthia Drive Begin of Designation to End of Designation - Reseal 0.5 Cyphers Lane Camber Drive to Brookdale Drive - Reseal 0.2 Darlings Island Road 2020 Work to End of Designation - Reseal 0.2 Darlings Island Road 2020 Work to End of Designation - Reseal 0.2 Darlyl Drive Route 102 to Christopher Drive - Second Seal 1.2 Davies Drive Brittain Road to Cynthia Drive - Reseal 0.1 de la Grande-Rivière Road Diamond Road to Powerline Area - Pulv/Double Seal 5.0 de l'Église Road Road Route 114 to Route 915 - Reseal 0.4 Didier Street Lee-Ann Avenue to Helene Avenue - Reseal 0.2 Doucet Road Route 144 to Soucy Road - Reseal 0.3 Dugan Road Post Road to End of Designation - Pulv/Double Seal 0.5 Dugan Road Post Road to End of Designation - Pulv/Double Seal 0.5 Dugan Road Post Road to End of Designation - Pulv/Double Seal 0.5 Dugan Road Post Road to End of Designation - Pulv/Double Seal 0.5 Desearch Road Route 144 to Soucy Road - Reseal 0.9 Fernwood Drive Road 1.5 Route 10 to Shallon Lane - Second Seal 1.5	Chaleur Street	Route 315 to Carleton Drive - Reseal	0.1
Clearwiew Street Beaumont Road to Clearwiew Crescent (Private) - Reseal 0.2 Clearwater Drive Davies Drive to Ner-Rock Drive - Reseal 0.3 Cornelius Lane Deerwood Drive to Marlow Road - Reseal 0.3 Cook Avenue Charters Settlement Road to Rainbow Drive - Reseal 0.6 Country Wood Lane Beckles Way to Shallon Lane - Reseal 0.5 Cowe Road Route 115 to Scotch Settlement Road - Reseal 3.8 Crandall Road Brittain Road to End of Designation - Reseal 0.8 Crandall West Road Crandall Road to End of Chipseal - Reseal 0.2 Cynthia Drive Davies Drive to End of Designation - Reseal 0.2 Cynthia Drive Begin of Designation to End of Designation - Reseal 0.5 Cyphers Lane Camber Drive to Brookdale Drive - Reseal 0.2 Darlings Island Road 2020 Work to End of Designation - Reseal 0.2 Darly Drive Route 102 to Christopher Drive - Second Seal 1.2 Davies Drive Brittain Road to Cynthia Drive - Reseal 0.1 de la Grande-Rivière Road Diamond Road to Powerline Area - Pully/Double Seal 5.0 de l'Église Road Route 114 to Route 915 - Reseal 1.7 Devost Road Route 144 to End of Chipseal - Reseal 0.4 Didier Street Lee-Ann Avenue to Helene Avenue - Reseal 0.2 Doucet Road Route 144 to Soucy Road - Reseal 0.9 Ferrwood Drive Route 107 to Shallon Lane - Second Seal 1.5 Dugan Road Post Road to End of Designation - Pully/Double Seal 0.9 Ferrwood Drive Route 150 to Route 350 (In Loop) - Pully/Double Seal 0.9	Charters Settlement Road	2018 Contract to End of Designation - Pulv/Double Seal	1.1
Clearwater Drive Davies Drive to Ner-Rock Drive - Reseal 0.3 Cornelius Lane Deerwood Drive to Marlow Road - Reseal 0.5 Country Wood Lane Beckies Way to Shallon Lane - Reseal 0.5 Cowe Road Route 115 to Scotch Settlement Road - Reseal 0.5 Cowe Road Route 115 to Scotch Settlement Road - Reseal 0.8 Crandall Road Brittain Road to End of Designation - Reseal 0.8 Crandall West Road Crandall Road to End of Designation - Reseal 0.2 Cynthia Drive Davies Drive to End of Designation - Reseal 0.2 Cynthia Drive Begin of Designation to End of Designation - Reseal 0.5 Cyphers Lane Camber Drive to Brookdale Drive - Reseal 0.2 Darlings Island Road 2020 Work to End of Designation - Reseal 0.2 Darlyl Drive Route 102 to Christopher Drive - Second Seal 1.2 Davies Drive Brittain Road to Cynthia Drive - Reseal 0.1 de la Grande-Rivière Road Diamond Road to Powerline Area - Pulv/Double Seal 5.0 de l'Église Road Route 114 to Route 915 - Reseal 1.7 Devost Road Route 114 to Route 915 - Reseal 0.4 Didier Street Lee-Ann Avenue to Helene Avenue - Reseal 0.2 Doucet Road Route 144 to Soucy Road - Reseal 0.2 Doucet Road Route 144 to Soucy Road - Reseal 0.2 Doucet Road Route 144 to Soucy Road - Reseal 0.2 Doucet Road Route 144 to Soucy Road - Reseal 0.2 Doucet Road Route 144 to Soucy Road - Reseal 0.2 Doucet Road Route 144 to Soucy Road - Reseal 0.2 Doucet Road Route 144 to Soucy Road - Reseal 0.2 Doucet Road Route 144 to Soucy Road - Reseal 0.9 Fernwood Drive Road Route 10 to Shallon Lane - Second Seal 0.9 Fernwood Drive Road County Line - Second Seal 0.9	Chestnut Drive	Spruce Road to Base Road - Reseal	0.7
Cornelius Lane Deerwood Drive to Marlow Road - Reseal 0.3 Cook Avenue Charters Settlement Road to Rainbow Drive - Reseal 0.6 Country Wood Lane Beckies Way to Shallon Lane - Reseal 0.5 Cove Road Route 115 to Scotch Settlement Road - Reseal 3.8 Crandall Road Brittain Road to End of Designation - Reseal 0.8 Crandall West Road Crandall Road to End of Designation - Reseal 0.2 Cynthia Drive Davies Drive to End of Designation - Reseal 0.2 Cynthia Drive Begin of Designation to End of Designation - Reseal 0.2 Cynthia Drive Begin of Designation to End of Designation - Reseal 0.5 Cyphers Lane Camber Drive to Brookdale Drive - Reseal 0.2 Darlings Island Road 2020 Work to End of Designation - Reseal 5.2 Darryl Drive Route 102 to Christopher Drive - Second Seal 1.2 Davies Drive Brittain Road to Cynthia Drive - Reseal 5.2 Davies Drive Brittain Road to Cynthia Drive - Reseal 5.0 de la Grande-Rivière Road Diamond Road to Powerline Area - Pulw/Double Seal 5.0 de l'Église Road Bourgoin Road to Saint-Andre Village Limit and Saint-Andre Village Limit to Madawaska-Victoria County Line - Levelling 1.7 Devost Road Route 144 to Route 915 - Reseal 0.4 Didier Street Lee-Ann Avenue to Helene Avenue - Reseal 0.2 Doucet Road Route 144 to Soucy Road - Reseal 3.1 Dugan Road Post Road to End of Designation - Pulw/Double Seal 1.5 du Moulin Road Route 350 to Route 350 (in Loop) - Pulw/Double Seal 0.9 Fernwood Drive Route 10 to Shallon Lane - Second Seal 1.5	Clearview Street	Beaumont Road to Clearview Crescent (Private) - Reseal	0.2
Cook Avenue Charters Settlement Road to Rainbow Drive - Reseal 0.6 Country Wood Lane Beckies Way to Shallon Lane - Reseal 0.5 Cove Road Route 115 to Scottch Settlement Road - Reseal 3.8 Crandall Road Brittain Road to End of Designation - Reseal 0.8 Crandall West Road Crandall Road to End of Chipseal - Reseal 0.2 Cynthia Drive Davies Drive to End of Designation - Reseal 0.2 Cynthia Drive Begin of Designation to End of Designation - Reseal 0.5 Cyphers Lane Camber Drive to Brookdale Drive - Reseal 0.5 Cyphers Lane Camber Drive to Brookdale Drive - Reseal 0.2 Darlings Island Road 2020 Work to End of Designation - Reseal 5.2 Darryl Drive Route 102 to Christopher Drive - Second Seal 1.2 Davies Drive Brittain Road to Cynthia Drive - Reseal 0.1 de la Grande-Rivière Road Diamond Road to Powerline Area - Pulv/Double Seal 5.0 de l'Église Road Bourgoin Road to Saint-Andre Village Limit and Saint-Andre Village Limit to Madawaska-Victoria County Line - Levelling 1.7 Devost Road Route 114 to Route 915 - Reseal 1.7 Devost Road Route 144 to End of Chipseal - Reseal 0.2 Doucet Road Route 144 to Soucy Road - Reseal 3.1 Dugan Road Post Road to End of Designation - Pulv/Double Seal 1.5 du Moulin Road Route 350 to Route 350 (In Loop) - Pulv/Double Seal 1.5	Clearwater Drive	Davies Drive to Ner-Rock Drive - Reseal	0.3
Country Wood Lane Beckies Way to Shallon Lane - Reseal 0.5 Cove Road Route 115 to Scotch Settlement Road - Reseal 3.8 Crandall Road Brittain Road to End of Designation - Reseal 0.8 Crandall West Road Crandall Road to End of Chipseal - Reseal 0.2 Cynthia Drive Davies Drive to End of Designation - Reseal 0.2 Cynthia Drive Begin of Designation to End of Designation - Reseal 0.5 Cyphers Lane Camber Drive to Brookdale Drive - Reseal 0.2 Darlings Island Road 2020 Work to End of Designation - Reseal 0.2 Darryl Drive Route 102 to Christopher Drive - Second Seal 1.2 Davies Drive Brittain Road to Cynthia Drive - Reseal 0.1 de la Grande-Rivière Road Diamond Road to Powerline Area - Pulv/Double Seal 5.0 de l'Église Road Bourgoin Road to Saint-Andre Village Limit to Madawaska-Victoria County Line - Levelling 1.7 Devost Road Route 114 to Route 915 - Reseal 0.4 Didier Street Lee-Ann Avenue to Helene Avenue - Reseal 3.1 Dugan Road Post Road to End of Designation - Pulv/Double Seal 1.5 du Moulin Road Route 350 to Route 350 (In Loop) - Pulv/Double Seal 1.5 Fernwood Drive Route 10 to Shallon Lane - Second Seal 1.5	Cornelius Lane	Deerwood Drive to Marlow Road - Reseal	0.3
Cove Road Route 115 to Scotch Settlement Road - Reseal 3.8 Crandall Road Brittain Road to End of Designation - Reseal 0.8 Crandall West Road Crandall Road to End of Chipseal - Reseal 0.2 Cynthia Drive Davies Drive to End of Designation - Reseal 0.2 Cynthia Drive Begin of Designation to End of Designation - Reseal 0.5 Cyphers Lane Camber Drive to Brookdale Drive - Reseal 0.2 Darlings Island Road 2020 Work to End of Designation - Reseal 0.2 Darlyl Drive Route 102 to Christopher Drive - Second Seal 1.2 Davies Drive Brittain Road to Cynthia Drive - Reseal 0.1 de la Grande-Rivière Road Diamond Road to Powerline Area - Pulv/Double Seal 5.0 de l'Église Road Bourgoin Road to Saint-Andre Village Limit and Saint-Andre Village Limit to Madawaska-Victoria County Line - Levelling 1.7 Devost Road Route 114 to Route 915 - Reseal 0.4 Didier Street Lee-Ann Avenue to Helene Avenue - Reseal 0.2 Doucet Road Route 144 to Soucy Road - Reseal 3.1 Dugan Road Post Road to End of Designation - Pulv/Double Seal 1.5 du Moulin Road Route 350 to Route 350 (In Loop) - Pulv/Double Seal 0.9 Fernwood Drive Route 10 to Shallon Lane - Second Seal 1.5	Cook Avenue	Charters Settlement Road to Rainbow Drive - Reseal	0.6
Crandall Road Brittain Road to End of Designation - Reseal 0.8 Crandall West Road Crandall Road to End of Chipseal - Reseal 0.2 Cynthia Drive Davies Drive to End of Designation - Reseal 0.2 Cynthia Drive Begin of Designation to End of Designation - Reseal 0.5 Cyphers Lane Camber Drive to Brookdale Drive - Reseal 0.2 Darlings Island Road 2020 Work to End of Designation - Reseal 5.2 Darryl Drive Route 102 to Christopher Drive - Second Seal 1.2 Davies Drive Brittain Road to Cynthia Drive - Reseal 0.1 de la Grande-Rivière Road Diamond Road to Powerline Area - Pulv/Double Seal 5.0 de l'Église Road Bourgoin Road to Saint-Andre Village Limit and Saint-Andre Village Limit to Madawaska-Victoria County Line - Levelling 1.7 Devost Road Route 114 to Route 915 - Reseal 0.4 Didier Street Lee-Ann Avenue to Helene Avenue - Reseal 0.2 Doucet Road Route 144 to Soucy Road - Reseal 3.1 Dugan Road Post Road to End of Designation - Pulv/Double Seal 1.5 du Moulin Road Route 350 to Route 350 (In Loop) - Pulv/Double Seal 0.9 Fernwood Drive Route 10 to Shallon Lane - Second Seal 1.5	Country Wood Lane	Beckies Way to Shallon Lane - Reseal	0.5
Crandall West Road Crandall Road to End of Chipseal - Reseal 0.2 Cynthia Drive Davies Drive to End of Designation - Reseal 0.5 Cyphers Lane Camber Drive to Brookdale Drive - Reseal 0.2 Darlings Island Road 2020 Work to End of Designation - Reseal 5.2 Darryl Drive Route 102 to Christopher Drive - Second Seal 1.2 Davies Drive Brittain Road to Cynthia Drive - Reseal 0.1 de la Grande-Rivière Road Diamond Road to Powerline Area - Pulv/Double Seal 5.0 de l'Église Road Bourgoin Road to Saint-Andre Village Limit and Saint-Andre Village Limit to Madawaska-Victoria County Line - Levelling 1.7 Devost Road Route 114 to Route 915 - Reseal 0.4 Didier Street Lee-Ann Avenue to Helene Avenue - Reseal 0.2 Doucet Road Route 144 to Soucy Road - Reseal 1.5 du Moulin Road Route 350 to Route 350 (In Loop) - Pulv/Double Seal 0.9 Fernwood Drive Route 10 to Shallon Lane - Second Seal 1.5	Cove Road	Route 115 to Scotch Settlement Road - Reseal	3.8
Cynthia Drive Davies Drive to End of Designation - Reseal 0.2 Cynthia Drive Begin of Designation to End of Designation - Reseal 0.5 Cyphers Lane Camber Drive to Brookdale Drive - Reseal 0.2 Darlings Island Road 2020 Work to End of Designation - Reseal 5.2 Darryl Drive Route 102 to Christopher Drive - Second Seal 1.2 Davies Drive Brittain Road to Cynthia Drive - Reseal 0.1 de la Grande-Rivière Road Diamond Road to Powerline Area - Pulv/Double Seal 5.0 de l'Église Road Bourgoin Road to Saint-Andre Village Limit and Saint-Andre Village Limit to Madawaska-Victoria County Line - Levelling 8.4 Dennis Beach Road Route 114 to Route 915 - Reseal 1.7 Devost Road Route 144 to End of Chipseal - Reseal 0.4 Didier Street Lee-Ann Avenue to Helene Avenue - Reseal 3.1 Dugan Road Post Road to End of Designation - Pulv/Double Seal 1.5 du Moulin Road Route 350 to Route 350 (In Loop) - Pulv/Double Seal 0.9 Fernwood Drive Route 10 to Shallon Lane - Second Seal 1.5	Crandall Road	Brittain Road to End of Designation - Reseal	0.8
Cynthia Drive Begin of Designation to End of Designation - Reseal 0.5 Cyphers Lane Camber Drive to Brookdale Drive - Reseal 0.2 Darlings Island Road 2020 Work to End of Designation - Reseal 5.2 Darryl Drive Route 102 to Christopher Drive - Second Seal 1.2 Davies Drive Brittain Road to Cynthia Drive - Reseal 0.1 de la Grande-Rivière Road Diamond Road to Powerline Area - Pulv/Double Seal 5.0 de l'Église Road Bourgoin Road to Saint-Andre Village Limit and Saint-Andre Village Limit to Madawaska-Victoria County Line - Levelling 1.7 Dennis Beach Road Route 114 to Route 915 - Reseal 1.7 Devost Road Route 144 to End of Chipseal - Reseal 0.4 Didier Street Lee-Ann Avenue to Helene Avenue - Reseal 0.2 Doucet Road Route 144 to Soucy Road - Reseal 3.1 Dugan Road Post Road to End of Designation - Pulv/Double Seal 1.5 du Moulin Road Route 350 to Route 350 (In Loop) - Pulv/Double Seal 0.9 Fernwood Drive Route 10 to Shallon Lane - Second Seal 1.5	Crandall West Road	Crandall Road to End of Chipseal - Reseal	0.2
Cyphers Lane Camber Drive to Brookdale Drive - Reseal 0.2 Darlings Island Road 2020 Work to End of Designation - Reseal 5.2 Darryl Drive Route 102 to Christopher Drive - Second Seal 1.2 Davies Drive Brittain Road to Cynthia Drive - Reseal 0.1 de la Grande-Rivière Road Diamond Road to Powerline Area - Pulv/Double Seal 5.0 de l'Église Road Bourgoin Road to Saint-Andre Village Limit and Saint-Andre Village Limit to Madawaska-Victoria County Line - Levelling 1.7 Dennis Beach Road Route 114 to Route 915 - Reseal 1.7 Devost Road Route 144 to End of Chipseal - Reseal 0.4 Didier Street Lee-Ann Avenue to Helene Avenue - Reseal 0.2 Doucet Road Route 144 to Soucy Road - Reseal 3.1 Dugan Road Post Road to End of Designation - Pulv/Double Seal 1.5 du Moulin Road Route 350 to Route 350 (In Loop) - Pulv/Double Seal 0.9 Fernwood Drive Route 10 to Shallon Lane - Second Seal 1.5	Cynthia Drive	Davies Drive to End of Designation - Reseal	0.2
Darlings Island Road 2020 Work to End of Designation - Reseal 5.2 Darryl Drive Route 102 to Christopher Drive - Second Seal 1.2 Davies Drive Brittain Road to Cynthia Drive - Reseal 0.1 de la Grande-Rivière Road Diamond Road to Powerline Area - Pulv/Double Seal 5.0 de l'Église Road Bourgoin Road to Saint-Andre Village Limit and Saint-Andre Village Limit to Madawaska-Victoria County Line - Levelling 8.4 Dennis Beach Road Route 114 to Route 915 - Reseal 1.7 Devost Road Route 144 to End of Chipseal - Reseal 0.4 Didier Street Lee-Ann Avenue to Helene Avenue - Reseal 0.2 Doucet Road Route 144 to Soucy Road - Reseal 3.1 Dugan Road Post Road to End of Designation - Pulv/Double Seal 1.5 du Moulin Road Route 350 to Route 350 (In Loop) - Pulv/Double Seal 0.9 Fernwood Drive Route 10 to Shallon Lane - Second Seal 1.5	Cynthia Drive	Begin of Designation to End of Designation - Reseal	0.5
Darryl Drive Route 102 to Christopher Drive - Second Seal 1.2 Davies Drive Brittain Road to Cynthia Drive - Reseal 0.1 de la Grande-Rivière Road Diamond Road to Powerline Area - Pulv/Double Seal 5.0 de l'Église Road Bourgoin Road to Saint-Andre Village Limit and Saint-Andre Village Limit to Madawaska-Victoria County Line - Levelling 1.7 Dennis Beach Road Route 114 to Route 915 - Reseal 1.7 Devost Road Route 144 to End of Chipseal - Reseal 0.4 Didier Street Lee-Ann Avenue to Helene Avenue - Reseal 0.2 Doucet Road Route 144 to Soucy Road - Reseal 3.1 Dugan Road Post Road to End of Designation - Pulv/Double Seal 1.5 du Moulin Road Route 350 to Route 350 (In Loop) - Pulv/Double Seal 0.9 Fernwood Drive Route 10 to Shallon Lane - Second Seal 1.5	Cyphers Lane	Camber Drive to Brookdale Drive - Reseal	0.2
Davies Drive Brittain Road to Cynthia Drive - Reseal 0.1 de la Grande-Rivière Road Diamond Road to Powerline Area - Pulv/Double Seal 5.0 de l'Église Road Bourgoin Road to Saint-Andre Village Limit and Saint-Andre Village Limit to Madawaska-Victoria County Line - Levelling 1.7 Dennis Beach Road Route 114 to Route 915 - Reseal 1.7 Devost Road Route 144 to End of Chipseal - Reseal 0.4 Didier Street Lee-Ann Avenue to Helene Avenue - Reseal 0.2 Doucet Road Route 144 to Soucy Road - Reseal 3.1 Dugan Road Post Road to End of Designation - Pulv/Double Seal 1.5 du Moulin Road Route 350 to Route 350 (In Loop) - Pulv/Double Seal 0.9 Fernwood Drive Route 10 to Shallon Lane - Second Seal 1.5	Darlings Island Road	2020 Work to End of Designation - Reseal	5.2
de la Grande-Rivière Road Diamond Road to Powerline Area - Pulv/Double Seal 5.0 de l'Église Road Bourgoin Road to Saint-Andre Village Limit and Saint-Andre Village Limit to Madawaska-Victoria County Line - Levelling Dennis Beach Road Route 114 to Route 915 - Reseal 1.7 Devost Road Route 144 to End of Chipseal - Reseal 0.4 Didier Street Lee-Ann Avenue to Helene Avenue - Reseal 0.2 Doucet Road Route 144 to Soucy Road - Reseal 3.1 Dugan Road Post Road to End of Designation - Pulv/Double Seal 1.5 du Moulin Road Route 350 to Route 350 (In Loop) - Pulv/Double Seal Fernwood Drive Route 10 to Shallon Lane - Second Seal	Darryl Drive	Route 102 to Christopher Drive - Second Seal	1.2
de l'Église Road Bourgoin Road to Saint-Andre Village Limit and Saint-Andre Village Limit to Madawaska-Victoria County Line - Levelling Route 114 to Route 915 - Reseal 1.7 Devost Road Route 144 to End of Chipseal - Reseal 0.4 Didier Street Lee-Ann Avenue to Helene Avenue - Reseal 0.2 Doucet Road Route 144 to Soucy Road - Reseal 3.1 Dugan Road Post Road to End of Designation - Pulv/Double Seal du Moulin Road Route 350 to Route 350 (In Loop) - Pulv/Double Seal Fernwood Drive Route 10 to Shallon Lane - Second Seal 1.5	Davies Drive	Brittain Road to Cynthia Drive - Reseal	0.1
Madawaska-Victoria County Line - Levelling Dennis Beach Road Route 114 to Route 915 - Reseal 1.7 Devost Road Route 144 to End of Chipseal - Reseal 0.4 Didier Street Lee-Ann Avenue to Helene Avenue - Reseal Doucet Road Route 144 to Soucy Road - Reseal 3.1 Dugan Road Post Road to End of Designation - Pulv/Double Seal 1.5 du Moulin Road Route 350 to Route 350 (In Loop) - Pulv/Double Seal Fernwood Drive Route 10 to Shallon Lane - Second Seal 1.5	de la Grande-Rivière Road	Diamond Road to Powerline Area - Pulv/Double Seal	5.0
Devost Road Route 144 to End of Chipseal - Reseal 0.4 Didier Street Lee-Ann Avenue to Helene Avenue - Reseal 0.2 Doucet Road Route 144 to Soucy Road - Reseal 3.1 Dugan Road Post Road to End of Designation - Pulv/Double Seal 1.5 du Moulin Road Route 350 to Route 350 (In Loop) - Pulv/Double Seal 0.9 Fernwood Drive Route 10 to Shallon Lane - Second Seal 1.5	de l'Église Road		8.4
Didier Street Lee-Ann Avenue to Helene Avenue - Reseal 0.2 Doucet Road Route 144 to Soucy Road - Reseal 3.1 Dugan Road Post Road to End of Designation - Pulv/Double Seal 1.5 du Moulin Road Route 350 to Route 350 (In Loop) - Pulv/Double Seal 0.9 Fernwood Drive Route 10 to Shallon Lane - Second Seal 1.5	Dennis Beach Road	Route 114 to Route 915 - Reseal	1.7
Doucet RoadRoute 144 to Soucy Road - Reseal3.1Dugan RoadPost Road to End of Designation - Pulv/Double Seal1.5du Moulin RoadRoute 350 to Route 350 (In Loop) - Pulv/Double Seal0.9Fernwood DriveRoute 10 to Shallon Lane - Second Seal1.5	Devost Road	Route 144 to End of Chipseal - Reseal	0.4
Dugan Road Post Road to End of Designation - Pulv/Double Seal 1.5 du Moulin Road Route 350 to Route 350 (In Loop) - Pulv/Double Seal 0.9 Fernwood Drive Route 10 to Shallon Lane - Second Seal 1.5	Didier Street	Lee-Ann Avenue to Helene Avenue - Reseal	0.2
du Moulin Road Route 350 to Route 350 (In Loop) - Pulv/Double Seal 0.9 Fernwood Drive Route 10 to Shallon Lane - Second Seal 1.5	Doucet Road	Route 144 to Soucy Road - Reseal	3.1
Fernwood Drive Route 10 to Shallon Lane - Second Seal 1.5	Dugan Road	Post Road to End of Designation - Pulv/Double Seal	1.5
	du Moulin Road	Route 350 to Route 350 (In Loop) - Pulv/Double Seal	0.9
Frederick Lane Ludford Lane to Slipp Drive - Reseal 0.2	Fernwood Drive	Route 10 to Shallon Lane - Second Seal	1.5
	Frederick Lane	Ludford Lane to Slipp Drive - Reseal	0.2

Gerome Street	Adanac Street to Rainbow Drive - Reseal	0.2
Gillis Crescent	Darlings Island Road to Bell Avenue - Reseal	0.2
Green Avenue	Marlow Road to Nancy Avenue - Reseal	2.2
Greenfield Road	Route 110 to Backland Road - Pulv/Double Seal	7.0
Green's Point Road	Route 172 to End of Designation - Second Seal	1.5
Hailey Avenue	Green Avenue to Marlow Road - Reseal	0.1
Hallett Heights Road	Carlisle Road to End of Designation - Reseal	0.3
Hardwicke Road	Route 117 (East End) toward Hardwicke Wharf - Second Seal	3.2
Harry Lane	Slipp Drive to Madonna Drive - Reseal	0.2
Haut-Lamèque Road	Lamèque Town Limit to Route 305 - Pulv/Double Seal	3.6
Hélène Avenue	Cove Road to Didier Street - Reseal	0.3
Hillsleigh Court	Carlisle Road to End of Designation - Reseal	0.3
Holbrook Lane	Ludford Lane to Slipp Drive - Reseal	0.2
Holtville Road	Bloomfield Ridge Road to End of Chipseal - Reseal	7.4
Hughes Street	Darlings Island Road to Bell Avenue - Reseal	0.1
Isaac Allen Lane	Marlow Road to Menzies Drive - Reseal	0.1
Jacques Drive	Carleton Drive to End of Designation - Reseal	0.2
Joe King Bye Road	Joe King Drive to Ludford Lane - Reseal	0.1
Joe King Drive	Mazerolle Settlement Road to Lucy Lane - Reseal	1.0
Johnston Lane	Upper Durham Road to Lower Durham Road - Pulv/Double Seal	1.0
Jolicure Road	Route 16 to End of Chipseal - Reseal	3.1
Jordan Drive	Mikayla Street to Amelia Street - Reseal	0.4
Kathleen Crescent	Cedar Ridge Drive to End of Designation - Reseal	0.4
Keddy Street	Brittain Road to End of Designation - Reseal	0.3
Kelly Street	Joe King Drive to Ludford Lane - Reseal	0.1
Kimberlee Lane	Darryl Drive to Hamilton Road - Second Seal	0.3
Kimberly Crescent	Ambleside Drive to End of Designation - Reseal	0.1
Kintore Road	Route 109 to Kintore Tower Road Area - Reseal	10.8
Lee-Ann Avenue	Cove Road to Didier Street - Reseal	0.3

Leek Street	Burnett Drive to Camber Drive - Reseal	0.2
Leger Street	Route 315 to End of Designation - Reseal	0.2
Leonce Street	Route 933 to End of Designation - Reseal	0.6
Levesque Drive	Cook Avenue to End of Designation - Reseal	0.4
Lower Durham Road	Route 628 to End of Designation - Reseal	7.5
Lucy Lane	Joe King Drive to Ludford Lane - Reseal	0.2
Ludford Bye Road	Ludford Lane to Slipp Lane - Reseal	0.2
Ludford Lane	Mazerolle Settlement Road to Holbrook Lane - Reseal	1.2
Ludlow Lane	Menzies Drive to Burnett Drive - Reseal	0.2
Madison Avenue	Cedar Circle Road to Shields Street - Reseal	0.4
Madonna Drive	Harry Lane to End of Designation - Reseal	1.3
Mannhurst Cross Road	Route 885 to Baseline Road - Second Seal	3.8
Mannhurst Road	Mannhurst Cross Road to Kings-Westmorland County Line - Second Seal	1.5
Maple Crescent	Cedar Avenue to Cedar Avenue (In Loop) - Reseal	0.8
Marian Way	Fernwood Drive to Country Wood Lane - Reseal	1.0
Marie Lane	Tanya Avenue to Sandlewood Lane - Reseal	0.4
Marlow Road	Route 640 to Nancy Avenue - Reseal	3.0
Mataya Drive	Beckies Way to End of Designation - Reseal	1.9
Mathilda Street	Middle River Road to End of Designation - Reseal	0.4
McBain Road	Marlow Road to Menzies Drive - Reseal	0.1
McGovern Drive	Brittain Road to Worlynn Crescent - Reseal	0.5
McKenzie Road	Brittain Road to End of Designation - Reseal	0.4
Meadow Drive	Darlings Island Road to End of Designation - Reseal	2.8
Meadow Way	Valley Park Lane to Morin Avenue - Reseal	0.2
Melissa Street	Route 10 to End of Designation - Reseal	1.0
Menzies Drive	Route 640 to End of Designation - Reseal	1.6
Michael Street	Brittain Road to Cynthia Drive - Reseal	0.1
Middle River Road	Bathurst City Limit to Junction of Rio Grande Road/Theriault Road - Reseal	7.0
Mikayla Street	Smith Road to Jordan Drive - Reseal	0.2
	1	1

Mill Bank Road	Route 101 to End of Designation - Pulv/Double Seal	0.5
Monica Court	Cook Avenue to End of Designation - Reseal	0.4
Montagne-à-Comeau Road	de l'Eglise Road to End of Designation - Reseal	8.0
Morin Avenue	Route 750 to Meadow Way - Reseal	0.2
Nancy Avenue	Green Avenue to Marlow Road - Reseal	0.1
Ner-Rock Drive	Brittain Road to Clearwater Drive - Reseal	0.1
Notre-Dame-de-Lourdes Road	Siegas No. 1 Road to Soucy Road - Second Seal	10.4
Oak Drive	Riverside Crescent to Sunset Valley Road - Reseal	0.2
Parkindale Road	Route 895 to Route 905 - Pulv/Double Seal	6.5
Parson Road	Route 16 to Jolicure Road - Reseal	0.8
Pine Avenue	Poplar Street to Birch Crescent - Reseal	0.1
Point Road	Intersection of Oak Drive and Sunset Valley Road to Sunset Drive - Reseal	0.1
Pokiok Settlement Road	Route 635 to Gibson Road - Pulv/Double Seal	5.1
Poplar Street	Pine Avenue to Cedar Avenue - Reseal	0.2
Rainbow Drive	Charters Settlement Road to Cook Avenue - Reseal	1.6
Raspberry Lane	Fernwood Drive to Rockwood Way - Reseal	0.2
Red Rock Road	Route 770 to Route 785 - Pulv/Double Seal	6.2
Rennie Lane	Carlisle Road to End of Designation - Reseal	0.2
Riva Ridge Road	Carlisle Road to End of Designation - Reseal	0.8
Riverside Crescent	Junction of Oak Drive and Sunset Drive to End of Designation - Reseal	0.2
Robby Street	Island View Drive to Madison Avenue - Reseal	0.8
Robinson Lane	Green Avenue to Marlow Road - Reseal	0.1
Rockwood Way	Route 10 to End of Designation - Second Seal	1.8
Rolling Hill Drive	Route 10 to Beckies Way - Second Seal	2.3
Rosedale Road	Route 590 to Bennetts Lake - Second Seal	5.5
Rosedale Road	Bennetts Lake to Route 103 - Pulv/Double Seal	5.1
Route 104	Route 570 to Howard Brook Road Area - Second Seal	6.4
Route 105	Murch Brook (M682) toward Route 610 - Levelling	8.0
Route 107	East Knowlesville Road to East Glassville Road - Pulv/Double Seal	3.8

Route 322	North Tetagouche Road to Saint-Laurent Road Area - Levelling	9.7
Route 430	2019 Reseal to Hilltop Road - Reseal	5.4
Route 440	Bay du Vin River #7 (B216) Area toward Villa Laplatte Road - Levelling	7.4
Route 440	Bay du Vin Road Area toward Bay du Vin River #7 (B216) - Pulv/Double Seal	1.5
Route 440	Villa Laplatte Road Area to Rogersville Village Limit - Pulv/Double Seal	4.1
Route 485	Route 490 to Village des Cormier Road - Levelling	8.2
Route 505	Gaspereau River #1 (G135) to Beattie Creek #1 (B252) - Reseal	5.4
Route 510	2024 Contract to Route 470 - Reseal	9.5
Route 570	Cold Stream # 2 Area toward Shaw Road - Pulv/Double Seal	0.9
Route 595	Grant Brook (G485) to Stairs Hill Road - Second Seal	4.7
Route 595	Stairs Hill Road to Bull Lake Area - Second Seal	6.9
Route 635	Railroad Crossing to Club Road - Levelling	5.3
Route 690	Scotchtown Road to Thorne Pond Brook #1 Area (QD02) - Pulv/Double Seal	7.1
Route 750	Maxwell Crossing Road to Murphy Road - Pulv/Double Seal	3.4
Route 825	Saint John City Limit toward Old Black River Road - Pulv/Double Seal	8.2
Route 870	Collina Road to Route 875 - Second Seal	9.9
Route 870	Route 10 to Collina Road - Reseal	3.6
Route 880	Route 121 to Route 10 - Levelling	8.8
Route 895	Parkindale Road to Sugarbush Road - Levelling	2.9
Route 895	Lewis Road to Synton Road - Pulv/Double Seal	8.5
Route 915	Newfoundland Creek to Alma Village Limits - Reseal	6.3
Sandlewood Lane	Begin of Designation West of Marie Lane to End of Designation East of Marie Lane - Reseal	0.3
Sarah Lane	Slipp Drive to Madonna Drive - Reseal	0.2
Scott Road	Route 106 to Wheaton Settlement Road - Second Seal	5.4
Shallon Lane	Fernwood Drive to Country Wood Lane - Reseal	1.1
Shawnee Street	Island View Drive to Cedar Circle Road - Reseal	0.2
Shortcut Road	Route 114 to Route 915 - Reseal	2.1
Sirois Road	Sainte-Anne-de-Madawaska Village Limit to Montagne-des-Neige Road - Levelling	
Slipp Drive	Mazerolle Settlement to Harry Lane - Reseal	1.5
	ı	

Smith Road	Route 640 to Mikayla Street - Reseal	1.6
Snider Mountain Road	Route 10 to End of Chipseal - Reseal	6.0
Snowball Drive	Slipp Drive to Madonna Drive - Reseal	0.2
South Barnaby Road	Route 118 to Route 126 - Reseal	9.2
Sormany Road	Trois Cantons Road Area to End of Designation - Second Seal	4.0
Spruce Road	Route 111 to Chestnut Drive - Reseal	0.4
Stephen Street	Brittain Road to Cynthia Drive - Reseal	0.1
Stockdale Road	Darlings Island Road to End of Designation - Reseal	0.7
Sunset Drive	Junction of Riverside Crescent and Oak Drive to Point Road - Reseal	0.2
Sunset Valley Road	Junction of Michael Street and Cynthia Drive to Point Road - Reseal	2.1
Sutherland Brook Road	Junction of Violette Station Road/Canton Road to End of Chipseal - Reseal	6.8
Tayce Road	Green Avenue to Marlow Road - Reseal	0.1
Taylor Drive	Camber Drive to Beaver Lane - Reseal	0.4
Taylor Lake Road	Route 111 to End of Designation - Reseal	4.5
Tower Hill Road	Route 750 to Route 755 - Reseal	5.9
Trois-Milles Road	Road Start of Chipseal to Edmundston City Limit - Pulv/Double Seal	
Tweedside Road	Lane 8 Area to End of Chipseal - Second Seal	5.0
Upper Durham Road	Route 628 to Johnston Lane - Pulv/Double Seal	0.7
Upper Durham Road	Route 628 to Johnston Lane - Pulv/Double Seal	6.2
Val-Doucet Road	Route 135 to Theophile Road Area - Reseal	7.2
Valley Park Lane	Route 750 to Meadow Way - Reseal	
Walker Road	Route 275 to End of Designation - Levelling	1.8
Wallace Lane	Marlow Road to Menzies Drive - Reseal	0.2
Wesley Way	Fernwood Drive to Rockwood Way - Reseal	0.4
Wheaton Settlement Road	McKinnon Road to Junction of Intervale/Fawcett Hill - Second Seal	3.9
Wickett Lane	Slipp Drive to Madonna Drive - Reseal	0.2
Worlynn Crescent	McGovern Drive to McGovern Drive (In Loop - West to East) - Reseal	0.3
	1	

GRADING

ROAD NAME	DESCRIPTION	LENGTH (KM)
Route 2	Route 2 Mapleton Road Interchange Modifications	0.8
Route 8	Slope Repair - Ludlow	0.3
Route 105	Slope Repair Route 109/105 Intersection- Perth Andover	0.2
Route 114	Slope Repair - Harvey	0.1
Route 114	Slope Repair - Lower Cape	0.1
Route 390	Slope Repair - Gladwyn	0.6
Route 655	Route 655, Wilsey Road Roundabout	0.4
Route 8	Bartibog Rr Bridge 2 (B144) to Tabusintac Rr Bridge (T015) - Wildlife Fence	17.7
Route 8	Bartibog Rr Bridge 2 (B144) and Tabusintac Rr Bridge 3 (T015) - Wildlife Crossing(s)	

BRIDGES

ID	ROAD NAME	DESCRIPTION
B030	Queens Ridge Road	Back Creek #7
B234	Currie Road	Bear Brook #2
B276	Route 101	Beaver Dam - Multi Year
B760	Route 108	Route 108 Culvert #5
C472	Route 470	Coal Branch River #1
C816	Route 107	Craig Brook
E390	de L' Eglise Street	Eel River #2
F550	Forest City Road	Forest City International Bridge
G630	Rang 5 Road	Green River #4
G635	Deuxième-Sault Road	Green River #5
H505	Shaw Road	Henderson Brook # 1
M472	Route 17	Mill Stream #4
N010	Route 595	Nackawic River #2 - Multi Year
N120	Route 148	Nashwaak River #5
N260	Newcastle Centre Road	Newcastle Creek #1
N290	Route 915	Newfoundland Creek
N445	Smith Road	North Forks #3
N580	Kenneth Road	North Shikatehawk River #1
N805	Route 3	Oliver Brook
N815	Shaw Road	O'Neil Brook #2
N905	Bellefond Road	Ox Brook #2
P220	Lower Rockport Road	Pecks Cove
R230	Bas-De-L'Allée Road	Richard Bridge
R265	Main River Creek	Richibucto River #2 - Multi Year
S199	Route 132	Scoudouc River #3

S726	Route 1	St. Croix River #2.5 International Bridge
T240	Second Lake Road	Third Lake Outlet
T300	Route 122	Thoroughfare International Bridge
U500	Northwest Road	Upper Wildcat Brook
W615	Northwest Road	Wildcat Brook

^{*}Projects in bold have a spend of \$5 million or greater

LARGE CULVERTS

ID	ROAD NAME	DESCRIPTION
CB20	Route 105	Route 105 Culvert #25
CN05	Route 585	Route 585 Culvert #1
CN06	Route 585	Route 585 Culvert #2
GC01	Lebouthillier Road	Lebouthillier Road Culvert
KC03	Route 11	Black River Culvert #2
KR07	Route 505	Jos-Allain Brook Culvert
KR26	Route 11	Route 11 Culvert #39
KR27	Route 11	Route 11 Culvert #40
MY08	Deuxieme Sault Road	Deuxieme Sault Road Culvert #1 (Chemin Titus)
NG02	Route 11	Little Black River Culvert #1
NP04	Route 11	Mill Cove Brook Culvert #2
NQ03	Route 430	Mclaughlin Brook Culvert #1
QE34	Route 10	Route 10 Culvert No. 5
QG03	Route 102	Route 102 Culvert #22
RE03	Route 17	Archibald Brook Culvert #1
YB07	Route 105	Alex Creek Culvert #1

FERRY PROJECTS

ID	ROAD NAME	DESCRIPTION
B11F09	N/A	F09 Westfield Landing - Landing Renewal
B11F79	N/A	F79 Woolastook Ferry Dry Dock Inspection & Refit
B11F60	N/A	F60 Henry Nase Dry Dock Inspection & Refit
B11F21	N/A	F21 Gagetown Landing - Landing Renewal
B11F22	N/A	F22 Lower Jemseg Landing - Landing Renewal