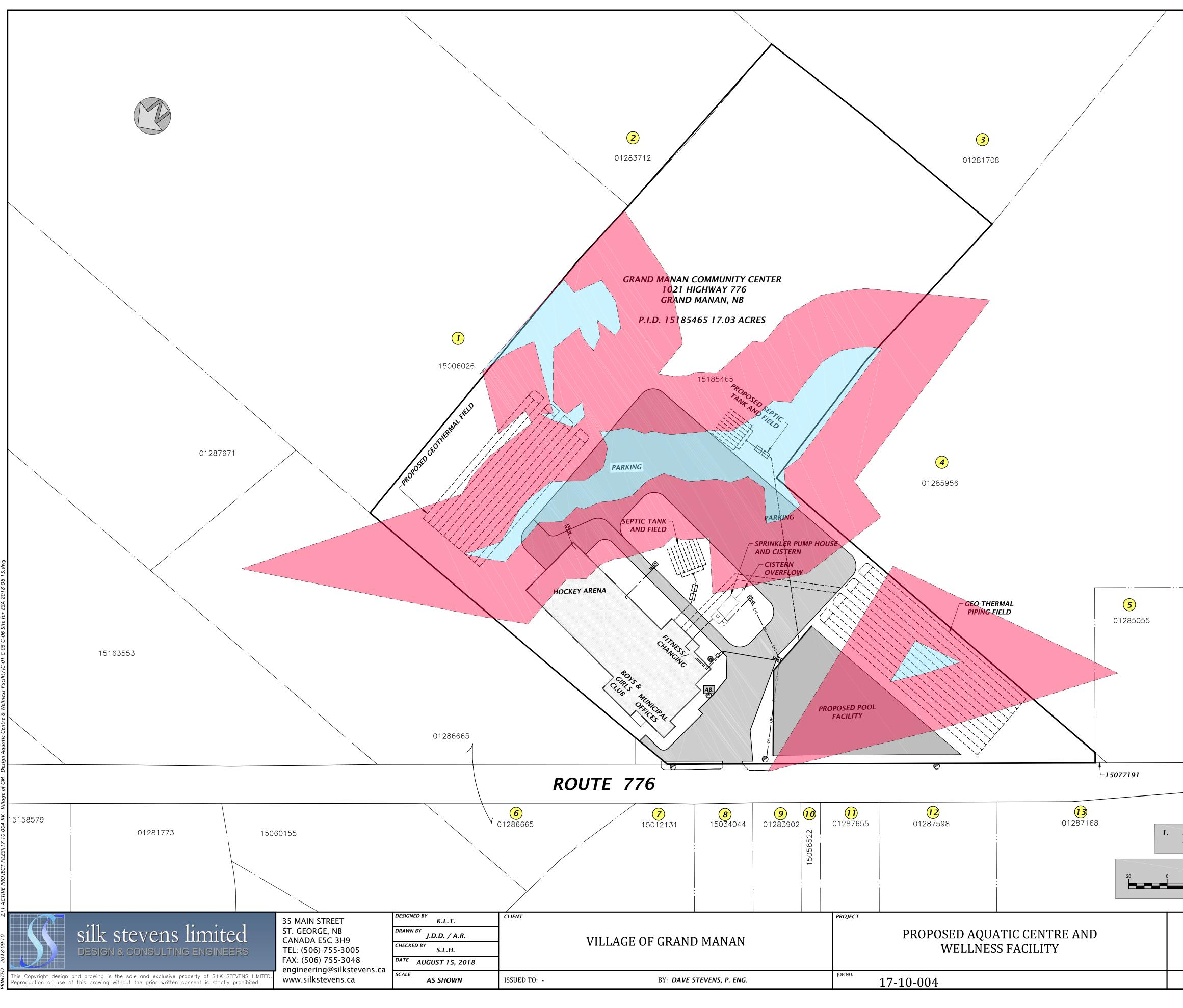
## **APPENDIX 'C'**

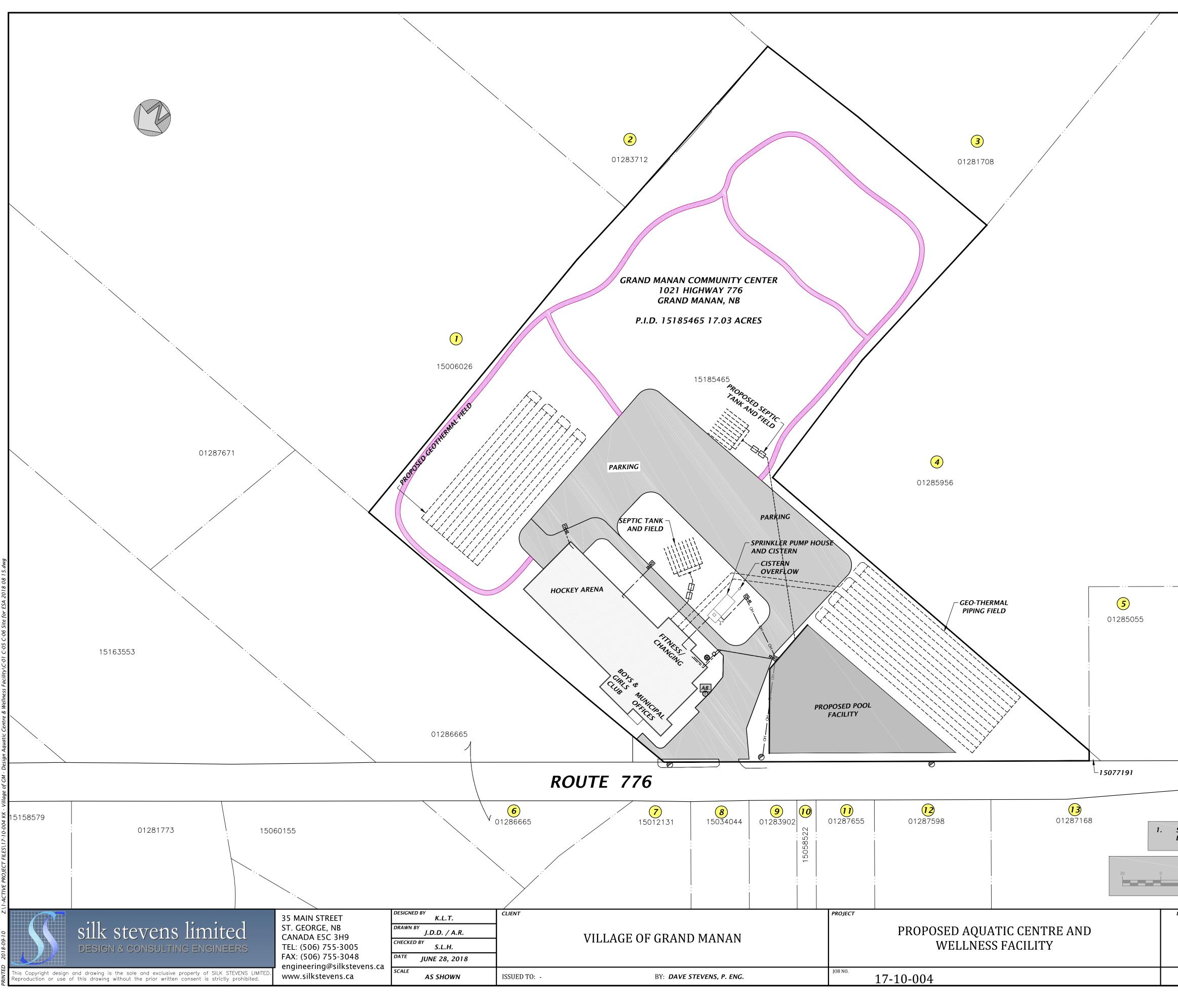
## Proposed Project Development – Drawings

- C-05 Proposed Project Site Plan Wetland Setbacks
- C-02 Proposed Project Site Plan Future Developments
- Proposed Floor Layout



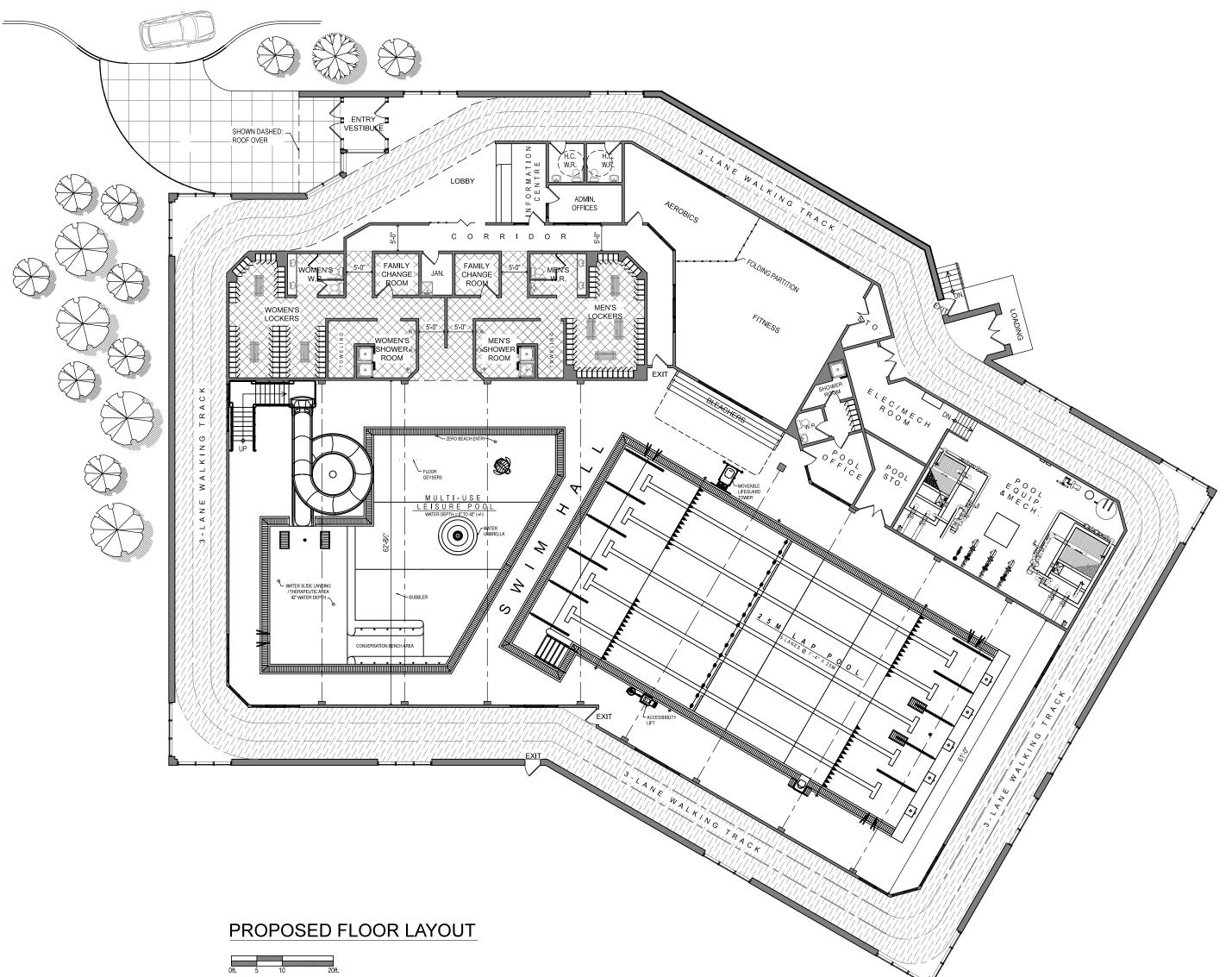
	01279041		15046121		
				150461	39
	15063076	15063084			
SOURCE OF PHOTO SERVICE NEW BRUNSWICK DATED MAY 2015					520
20	METRES 40 1 : 1000	60 80	100		
DRAWING TITLE PROPOSED PROJECT SITE PLAN WITH DELINEATED WETLAND				drawing no. C-05	
REV. DESCRIPTION				sheet no. 5 OF 6	

	LEGEND
	COMMUNITY CENTER LINES
	ADJACENT PROPERTY LINES
	UNDERGROUND SEPTIC
	GEO-THERMAL PIPING SUPPLY & RETURN
<u> </u>	BURIED ELECTRICAL CABLE
— он —	OVERHEAD POWER LINE
<mark>0</mark> →¤	LAMP POST
Ð	POWER POLE
8	DOMESTIC WATER WELL
Ŵ	DOMESTIC WATER WELL (ABANDONED)
	30m SETBACK (POPMA, JUNE 16, 2018)
	DELINEATED WETLAND (POPMA, JUNE 16, 2018)
	30m SETBACK (POPMA, JUNE 16, 2018)
	DELINEATED WETLAND (POPMA, JUNE 16, 2018)



01279041 15046121			
15046139			
15063076 15063004			
15063076 15063084 01279520	01279520		
OURCE OF PHOTO SERVICE NEW RUNSWICK DATED MAY 2015			
METRES 20 40 60 80 100	/		
DRAWING TITLE DRAWING			
PROPOSED PROJECT SITE PLAN	-06		
FUTURE DEVLEOPMENTS	OF 6		
REV. DESCRIPTION	51 0		

	LEGEND
	COMMUNITY CENTER LINES
	ADJACENT PROPERTY LINES
	UNDERGROUND SEPTIC
	GEO-THERMAL PIPING SUPPLY & RETURN
	BURIED ELECTRICAL CABLE
— он —	OVERHEAD POWER LINE
0 ¤	LAMP POST
0	POWER POLE
8	DOMESTIC WATER WELL
Ŵ	DOMESTIC WATER WELL (ABANDONED)
	30m SETBACK PER GEO NB 1:2500 MAPPING
	WETLAND PER GEO NB 1:2500 MAPPING
	30m SETBACK PER GEO NB 1:2500 MAPPING
	WETLAND PER GEO NB 1:2500 MAPPING









AQUATIC and WELLNESS CENTRE CONCEPT & FEASIBILITY, OCTOBER 11 2016



