


APPENDIX B: Aerial Photos



Aerial Photo 1: 1928 DNR aerial photo 1928-727-018 (note subject site in red).




Aerial Photo 2: 1944 DNR aerial photo 1944-7319-052 (note initial mining activity and subject site in red circle)



Aerial Photo 3: 1953 DNR aerial photo 1953-2947-139 (note mining activity and subject site in red)



Aerial Photo 4: 1963 DNR aerial photo 1963-6312-138 (note mining activity and subject site in red)



Aerial Photo 5: 1982 DNR aerial photo 1982-502-139 (note subject site in red).



Aerial Photo 6: 1998 DNR aerial photo 1998-512-014 (note completed mining activity and subject site in red).



Aerial Photo 7: 2008 DNR aerial photo 2008-512-095 (note mining activity and subject site in red).